

Report Created: January 03, 2024

Physical arches articulated with molding on the primary elevation, with an oval **Description:** window in the gable end and a simple frieze band. The primary entrance

consists of an original paneled door with early hardware set into a molded surround with partial sidelights and an elliptical fanlight. The single-story wing has a full-width entry porch leading to a secondary entrance. The carriage barn has a gable roof, sliding door, board-and-batten siding, and a shed addition with twelve-over-twelve wood windows.

SIGNIFICANCE/HISTORY

Approx. Date 1820-1859

Range of

Construction:

Specific Date of ca. 1826

Construction (if

known):

Architect(s)/Buil

Statement of The Carrington House was constructed circa 1826 or earlier. The house has

Significance: been determined to be individually eligible for listing in the State and National Register of Historic Places by NYSHPO under Criterion C in the area of Architecture as an excellent example of Federal-style domestic architecture in Madison County. As a contributing resource to the Peterboro Historic District, the house also appears to meet National Register Criterion C in the area of Architecture and Criterion A in the area of Social History for its association with the development of the hamlet of Peterboro into a center for progressive thought and activism in the mid-nineteenth century.

Bibliography: NYSHPO. 1992. Eligibility Evaluation for the Elisha Carrington House. Available at: https://cris.parks.ny.gov/ (Accessed December 2023).

SURVEYOR RECOMMENDATION

Proposed Eligible

Eligibility:

Proposed Peterboro Historic District



Report Created: January 03, 2024

Historic District: Peterboro Historic District

SURVEY INFORMATION

Survey Project Historic Resources Survey, Hoffman Falls Wind Project, Towns of Fenner,

Name: Nelson, Smithfield, and Eaton, Madison County, New York

Survey Project 23SR00571

Number:



Report Created: January 03, 2024



North elevation



East and north elevations



Carriage house, view south



North and west elevations



Report Created: January 03, 2024



Detail, entry



Report Created: January 03, 2024

4543 Peterboro Road, Smithfield

USN:

Property Name: Peterboro Land Office

Historic Property Name:

Address: 4543 Peterboro Road

Municipality: Smithfield

County: Madison

Zip: 13134

Parcel ID:

Lat/Long: 42.9676, -75.6871



DESCRIPTION

Current Use:

Historic Use:

Materials: <Foundation> - No Data <Walls> - No Data <Roof> - No Data

Architectural Classification:

Outbuildings /

Landscape

Features:

Alterations:

Physical The Peterboro Land Office is a small, single-story, two-room brick building **Description:** with a gable roof and brick chimney, a gabled entry vestibule, and two small

gabled additions at the rear. The building has Federal-style detailing

including narrow cornice returns at the gable ends, an arched door opening on the primary elevation, and a blind elliptical window in the gable end of the



Report Created: January 03, 2024

Physical primary elevation. Windows are six-over-six wood sash.

Description:

SIGNIFICANCE/HISTORY

Approx. Date 1750-1819

Range of Construction:

Specific Date of 1804

Construction (if

known):

Architect(s)/Buil

Statement of The Peterboro Land Office was constructed in 1804 to house the records of

Significance: Peter Smith's land transactions. Smith, who is the namesake of both the

hamlet of Peterboro and the Town of Smithfield, became wealthy as a trader of expropriated Oneida land. The Peterboro Land Office is listed in the State and National Register of Historic Places under Criterion C in the area of Architecture and Criterion A in the area of Exploration/Settlement. The land office is also a contributing resource to the National Historic Landmark Gerrit

Smith Estate, upon which it is located.

Bibliography: Harwood, J.F. 1984. Peterboro Land Office. National Register of Historic

Places Inventory - Nomination Form. United States Department of the Interior, National Park Service. Available at: https://cris.parks.ny.gov

(Accessed December 2023).

SURVEYOR RECOMMENDATION

Proposed Eligible

Eligibility:

Proposed Peterboro Historic District

Historic District:

SURVEY INFORMATION



Report Created: January 03, 2024

Survey Project Historic Resources Survey, Hoffman Falls Wind Project, Towns of Fenner,

Name: Nelson, Smithfield, and Eaton, Madison County, New York

Survey Project 23SR00571

Number:



Report Created: January 03, 2024



West and south elevation



North and west elevations



View northwest



West elevation



Report Created: January 03, 2024

4543 Peterboro Road, Smithfield

USN:

Property Name: Gerrit Smith Estate

Historic Property Name:

Address: 4543 Peterboro Road

Municipality: Smithfield

County: Madison

Zip: 13134

Parcel ID:

Lat/Long: 42.9675, -75.6874



DESCRIPTION

Current Use: Recreation and Culture, Domestic

Historic Use: Domestic, Commerce/Trade

Materials: <Foundation> - No Data <Walls> - No Data <Roof> - No Data

Architectural Federal

Classification:

Outbuildings / Barn, Walls or Fences, Statuary Sculpture or Monument, other

Landscape Features:

Alterations:

Physical The Gerrit Smith Estate is an approximately 7.8-acre site including five

Description: extant buildings (the Peterboro Land Office and attached smokehouse, a barn, a former laundry, and the "Lodge"), as well as the site of the Smith

Mansion (not extant) and an iron fence. The Peterboro Land Office,

constructed in 1804, is a single-story, two-room Federal-style brick building



Report Created: January 03, 2024

Physical with an attached smokehouse. The "Lodge" is a two-story Greek

Description: Revival-derived vernacular residence in a gable-and-ell configuration with

vinyl siding. The barn is a single-story structure with a gable roof, a

gable-end sliding door, board-and-batten siding, and eight-over-twelve wood windows. The laundry is a single-story building with clapboard siding and wood windows with varying light configurations. The estate is prominently

sited at the corner of Pleasant Valley Road/Oxbow Road and Main Street/Peterboro Road facing the Peterboro village green. A

mid-nineteenth-century iron fence partially encloses the property to the

south.

SIGNIFICANCE/HISTORY

Approx. Date 1750-1819

Range of Construction:

Specific Date of 1804

Construction (if

known):

Architect(s)/Buil

Statement of The Gerrit Smith Estate was listed in the State and National Register of

Significance: Historic Places in 1997 for its association with nationally known abolitionist,

philanthropist, and progressive activist Gerrit Smith (1797-1874). The estate is a well documented Underground Railroad site and is also associated with Peterboro's free Black community in the nineteenth century. The Gerrit

Smith Estate was designated as a National Historic Landmark in 2001.

Bibliography: Peckham, M. and K. Marion. 1996. Gerrit Smith Estate. National Register of

Historic Places Registration Form. Available at: https://cris.parks.ny.gov

(Accessed December 2023).

SURVEYOR RECOMMENDATION

Proposed Listed

Eligibility:



Report Created: January 03, 2024

Proposed Peterboro Historic District

Historic District:

SURVEY INFORMATION

Survey Project Historic Resources Survey, Hoffman Falls Wind Project, Towns of Fenner,

Name: Nelson, Smithfield, and Eaton, Madison County, New York

Survey Project 23SR00571

Number:



Report Created: January 03, 2024



Fence and Peterboro Land Office, view northwest



View northwest



Lodge, barn, laundry, and Peterboro Land Office; view northeast



View northeast



Report Created: January 03, 2024



Lodge; view northeast



Peterboro Land Office, south elevation



Peterboro Land Office; view southeast



Iron fence, view northwest



Report Created: January 03, 2024



Barn and Laundry; view northeast



Report Created: January 03, 2024

4723 Peterboro Road, Smithfield

USN:

Property Name: Peterboro Cemetery

Historic Property Name:

Address: 4723 Peterboro Road

Municipality: Smithfield

County: Madison

Zip: 13408

Parcel ID:

Lat/Long: 42.9711, -75.6767



DESCRIPTION

Current Use: Funerary

Historic Use: Funerary

Materials: <Foundation> - No Data <Walls> - No Data <Roof> - No Data

Architectural Classification:

Outbuildings / other, Walls_or_Fences

Landscape Features:

Alterations:

Physical Peterboro Cemetery is an approximately 5-acre community cemetery just **Description:** east of the hamlet of Peterboro. It contains an estimated 2,100 burials dating

from about 1805 to the present. Grave markers are arranged in north-south rows and represent common funerary art motifs of the nineteenth century. Plantings include several ornamental trees and shrubs and a hedge of



Report Created: January 03, 2024

Physical evergreens. A stone vault is located along Peterboro Road.

Description:

SIGNIFICANCE/HISTORY

Approx. Date 1750-1819

Range of Construction:

Specific Date of ca. 1805

Construction (if known):

Architect(s)/Buil

Statement of Peterboro Cemetery was established in about 1805 and contains many

Significance: grave markers dating to the nineteenth century. It is the burial place of nationally known abolitionist and progressive philanthropist Gerrit Smith. Peterboro Cemetery appears to meet National Register Criterion A in the area of Exploration/Settlement for its association with the early development of the hamlet of Peterboro. It also appears to meet Criterion C in the are of Art for its collection of nineteenth-century grave markers representing period funerary motifs.

Bibliography: Find A Grave. 2023. "Peterboro Cemetery." Added May 4, 2006. Available

at: https://www.findagrave.com/cemetery/2175513/peterboro-cemetery

(Accessed December 2023).

SURVEYOR RECOMMENDATION

Proposed Eligible

Eligibility:

Proposed

Historic District:

SURVEY INFORMATION

Survey Project Historic Resources Survey, Hoffman Falls Wind Project, Towns of Fenner,



Report Created: January 03, 2024

Name: Nelson, Smithfield, and Eaton, Madison County, New York

Survey Project 23SR00571

Number:



Report Created: January 03, 2024



View northwest



View northeast



View north



Vault, view north



Report Created: January 03, 2024





View east View north



Report Created: January 03, 2024

Pleasant Valley Road, Nelson

USN:

Property Name: Wescott Cemetery

Historic Property Wescott Cemetery

Name:

Address: Pleasant Valley Road

Municipality: Nelson

County: Madison

Zip: 13408

Parcel ID:

Lat/Long: 42.9189, -75.7106



DESCRIPTION

Current Use: Funerary

Historic Use: Funerary

Materials: <Foundation> - No Data <Walls> - No Data <Roof> - No Data

Architectural Classification:

Outbuildings / Statuary_Sculpture_or_Monument

Landscape Features:

Alterations:

Physical The Westcott Cemetery is located on a hill above Pleasant Valley Road and **Description:** is accessed by a flight of concrete steps with pipe railings. Pipe rails are also

used for fencing along the cemetery edge which is marked by mature trees.

An estimated 173 grave markers are present and are arranged in rows

flanking a center walkway. The stones are dated between 1813 and 1922.



Report Created: January 03, 2024

SIGNIFICANCE/HISTORY

Approx. Date 1750-1819

Range of Construction:

Specific Date of 1813

Construction (if

known):

Architect(s)/Buil

Statement of The Westcott Cemetery land was deeded to a Town of Nelson committee to

Significance: be used as a burying ground for Town residents, though it is likely that its

location in the northeast corner of Nelson allowed residents of neighboring towns to be buried here, as well. The cemetery appears to meet National Register Criterion A in the area of Exploration/Settlement for its association with the early development of the Town of Nelson. It also appears to meet Criterion C in the area of Art for its collection of nineteenth-century grave

markers displaying common styles of mortuary art of the period.

Bibliography: Weiskotten, Daniel H. Wescott Cemetery, Town of Nelson, Madison County,

NY.

https://sites.rootsweb.com/%7Enyccazen/Cemeteries/Nelson/WestcottCem.

SURVEYOR RECOMMENDATION

Proposed Eligible

Eligibility:

Proposed

Historic District:

SURVEY INFORMATION

Survey Project Historic Resources Survey, Hoffman Falls Wind Project, Towns of Fenner,

Name: Nelson, Smithfield, and Eaton, Madison County, New York

Survey Project 23SR00571

Number:



Report Created: January 03, 2024







Miscellaneous stones.



Cemetery stairs.



View northeast



Report Created: January 03, 2024

5255 Pleasant Valley Road, Smithfield

USN:

Property Name: National Abolition Hall of Fame and

Museum / Smithfield Presbyterian

Church

Historic Property Smithfield Presbyterian Church, Evans

Name: Academy, Smithfield Town Hall,

Peterboro Union School

Address: 5255 Pleasant Valley Road

Municipality: Smithfield

County: Madison

Zip: 13035

Parcel ID:

Lat/Long: 42.9656, -75.6879



DESCRIPTION

Current Use: RecreationandCulture

Historic Use: Religion, Education, Government, Social

Materials: <Foundation> - Stone <Walls> - Wood <Roof> - Asphalt

Architectural Federal, Italianate

Classification:

Outbuildings /

Landscape

Features:

Alterations:

Physical The Smithfield Presbyterian Church is a two-story Federal and

Description: Italianate-style former church with a gable roof surmounted by a square



Report Created: January 03, 2024

Physical clock tower with an octagonal belfry level. The three-bay-wide primary **Description:** elevation is symmetrically arranged with a centered entrance. Fenestration consists primarily of six-over-six wood windows. The roof eaves of the primary volume are enlivened with paired Italianate-style wood brackets, which are echoed at the clock level and octagonal belfry.

SIGNIFICANCE/HISTORY

Approx. Date 1820-1859

Range of

Construction:

Specific Date of 1820

Construction (if

known):

Architect(s)/Buil

Statement of The Smithfield Presbyterian Church was constructed in 1820 as a church

Significance: and remodeled in 1871 to serve as a school and town hall. It is closely associated with Gerrit Smith, the noted abolitionist and progressive activist who resided in the center of the hamlet of Peterboro, who attended the church and financed its remodeling in 1871. The building is listed in the State and National Register of Historic Places under Criterion A in the areas of Religion and Education, Criterion B in the areas of Social History and

Politics/Government, and Criterion C in the area of Architecture.

Bibliography: Carlson, R. 1994. Smithfield Presbyterian Church. National Register of Historic Places Registration Form. United States Department of the Interior,

National Park Service. Available at: https://cris.parks.ny.gov (Accessed

December 2023).

SURVEYOR RECOMMENDATION

Proposed Listed

Eligibility:

Proposed Peterboro Historic District

Historic District:



Report Created: January 03, 2024

SURVEY INFORMATION

Survey Project Historic Resources Survey, Hoffman Falls Wind Project, Towns of Fenner,

Name: Nelson, Smithfield, and Eaton, Madison County, New York

Survey Project 23SR00571

Number:



Report Created: January 03, 2024



South and east elevations



East Elevation



East and north elevations



Report Created: January 03, 2024

4126 Pratts Road, Eaton

USN:

Property Name: Pratts Hollow Hotel

Historic Property Pratts Hollow Hotel

Name:

Address: 4126 Pratts Road

Municipality: Eaton

County: Madison

Zip: 13409

Parcel ID:

Lat/Long: 42.9230, -75.6027



DESCRIPTION

Current Use: Domestic, Commerce/Trade

Historic Use: Commerce/Trade

Materials: <Foundation> - No Data <Walls> - Wood <Roof> - Metal

Architectural Classification:

Outbuildings /
Landscape
Features:

Alterations:

Physical The former Pratts Hollow Hotel is a two-story, L-shaped building with gable **Description**: roofs and wood shingle siding. Fenestration consists of one-over-one and

two-over-two replacement windows. Entrances on the west and south elevations (both are street-facing) are sheltered by wood porches. The few extant historic exterior details include cornice returns, turned porch posts,



Report Created: January 03, 2024

Physical and a brick chimney.

Description:

SIGNIFICANCE/HISTORY

Approx. Date 1820-1859

Range of

Construction:

Specific Date of Construction (if

known):

Architect(s)/Buil

Statement of The Pratts Hollow Hotel was built before about 1840 on a prominent corner

Significance: location in the hamlet of Pratts Hollow. Although it is still legible as a

mid-nineteenth-century hotel/tavern, alterations to the exterior including the replacement of windows and alteration of porches and siding materials has resulted in a loss of integrity of materials and workmanship. As a result, the Pratts Hollow Hotel does not appear to meet National Register eligibility

criteria.

Bibliography: Beers, D.G. 1875. Atlas of Madison County, New York. Pomeroy, Whitman

& Co., Philadelphia, PA. Available at:

https://historicmapworks.com/Atlas/US/7121/Madison+County+1875/New%2

French, J.H. 1859. Gillette's Map of Madison Co., New York. J.E. Gillette,

Publisher, Philadelphia, PA.

SURVEYOR RECOMMENDATION

Proposed Not Eligible

Eligibility:

Proposed

Historic District:



Report Created: January 03, 2024

SURVEY INFORMATION

Survey Project Historic Resources Survey, Hoffman Falls Wind Project, Towns of Fenner,

Name: Nelson, Smithfield, and Eaton, Madison County, New York

Survey Project 23SR00571

Number:



Report Created: January 03, 2024



West and south elevations



South elevation



North and west elevations



Report Created: January 03, 2024

4138 Pratts Road, Eaton

USN: 05304.000015

Property Name:

Historic Property

Name:

Address: 4138 Pratts Road

Municipality: Eaton

County: Madison

Zip: 13409

Parcel ID:

Lat/Long: 42.9242, -75.6028



DESCRIPTION

Current Use: Domestic

Historic Use: Domestic

Materials: <Foundation> - No Data <Walls> - Synthetics <Roof> - Asphalt

Architectural GreekRevival

Classification:

Outbuildings /

Landscape

Features:

Alterations:

Physical The residence at 4138 Pratts Road is a two-story Greek Revival-style house

Description: with a gable front orientation and a full-width, single-story porch. The exterior

is clad in wood clapboard, except the gable end on the primary elevation which features flush board siding and a fanlight. Windows are generally one-over-one replacement sash with molded surrounds. The primary



Report Created: January 03, 2024

Physical entrance consists of a paneled wood door flanked by sidelights and **Description:** colonnettes within a heavy molded surround. Alterations include the addition of non-historic window openings on the south elevation.

SIGNIFICANCE/HISTORY

Approx. Date 1820-1859

Range of

Construction:

Specific Date of

Construction (if

known):

Architect(s)/Buil

Statement of The residence at 4138 Pratts Road was constructed in the early nineteenth

Significance: century and is a typical example of a Greek Revival-style residence in a

hamlet setting. Desktop research did not reveal any associations which would lend historic significance sufficient to meet National Register Criteria A or B. The residence does not appear to have architectural significance

sufficient to meet National Register Criterion C.

Bibliography: Beers, D.G. 1875. Atlas of Madison County, New York. Pomeroy, Whitman

& Co., Philadelphia, PA. Available at:

https://historicmapworks.com/Atlas/US/7121/Madison+County+1875/New%2

Evans, G. 1853. Topographical Map of Madison County, New York. Anthony

D. Byles, Publisher, Philadelphia, PA. Available at:

https://www.loc.gov/resource/g3803m.la000516/ (Accessed December

2023).

SURVEYOR RECOMMENDATION

Proposed Not Eligible

Eligibility:

Proposed

Historic District:



Report Created: January 03, 2024

SURVEY INFORMATION

Survey Project Historic Resources Survey, Hoffman Falls Wind Project, Towns of Fenner,

Name: Nelson, Smithfield, and Eaton, Madison County, New York

Survey Project 23SR00571

Number:



Report Created: January 03, 2024







Report Created: January 03, 2024

4865 Pratts Road, Stockbridge

USN:

Property Name: Otis Marshall Farm

Historic Property Otis Marshall Farm

Name:

Address: 4865 Pratts Road

Municipality: Stockbridge

County: Madison

Zip: 13409

Parcel ID:

Lat/Long: 42.9587, -75.5932



DESCRIPTION

Current Use: Domestic, Agriculture/Subsistence

Historic Use: Domestic, Agriculture/Subsistence

Materials: <Foundation> - Stone <Walls> - Stone <Roof> - Metal

Architectural Federal

Classification:

Outbuildings / Barn, Walls or Fences

Landscape Features:

Alterations: Garage addition (pre-1955), livestock barn (1955-1982)

Physical The Otis Marshall Farm is a nineteenth-century farmstead consisting of a **Description:** two-story Federal-style stone residence, a nineteenth-century barn, and a

modern pole barn. The residence is a side-gabled, five-bay stone residence.

It has heavy block lintels over the fenestration, including a long, asymmetrical block over the tripartite entry. Though the entry has a



Report Created: January 03, 2024

Physical replacement door, it retains its sidelights and wood paneling. The gable **Description:** elevations feature rectangular attic windows. A narrow, undecorated frieze

elevations feature rectangular attic windows. A narrow, undecorated frieze lines the eaves, with shallow returns at the gables. Chimneys project above the metal roof at the end of each gable. The windows have been replaced with vinyl twelve-over-twelve sash. The front lawn is terraced with mortared stone retaining walls added between 1955 and 1982. A large, three-bay, attached garage (pre-1955) sided with wood or vinyl clapboard is perpendicular to the southwest corner, and projects past the south elevation. The property includes two large, side-gabled barns. The south dairy barn (nineteenth-century) is set on a walk-out parged stone or concrete foundation and the north livestock barn (pre-1982) opens to a paddock. The property is accessed by a driveway with stone retaining walls at the entries from Pratts Road and Stockbridge Falls Road.

SIGNIFICANCE/HISTORY

Approx. Date 1820-1859

Range of

Construction:

Specific Date of Construction (if

known):

Architect(s)/Buil

Statement of The Otis Marshall Farm appears to retain sufficient integrity of location,

Significance: setting, design, materials, workmanship, feeling, and association to convey

its eligibility to the National Register of Historic Places under Criterion C in the area of Architecture, as a good example of a late Federal-style stone

farmhouse.

Bibliography: NETROnline. 2023. Historic Aerial Imagery. Available at:

https://www.historicaerials.com/viewer (Accessed December 2023).

SURVEYOR RECOMMENDATION

Proposed Eligible



Report Created: January 03, 2024

Eligibility: Eligible

Proposed Historic District:

SURVEY INFORMATION

Survey Project Historic Resources Survey, Hoffman Falls Wind Project, Towns of Fenner,

Name: Nelson, Smithfield, and Eaton, Madison County, New York

Survey Project 23SR00571

Number:



Report Created: January 03, 2024



South and east elevations with terracing



North and east elevations



Barn and residence facing northwest



South and east elevations



Report Created: January 03, 2024





East elevation

View west



North and west elevations



View south



Report Created: January 03, 2024

5884 Quarry Road, Lincoln

USN: 05315.000156

Property Name: Nineteenth-century Farmstead

Historic Property Name:

Address: 5884 Quarry Road

Municipality: Lincoln

County: Madison

Zip: 13032

Parcel ID:

Lat/Long: 43.0081, -75.7989



DESCRIPTION

Current Use: Domestic, Agriculture/Subsistence

Historic Use: Domestic, Agriculture/Subsistence

Materials: <Foundation> - No Data <Walls> - Synthetics <Roof> - Asphalt

Architectural Classification:

Outbuildings / Barn, Garage or Carriage House

Landscape Features:

Alterations:

Physical The farmstead at 5884 Quarry Road is an approximately 111-acre farm

Description: consisting of a modest residence, a barn complex including an English barn and a gambrel-roofed dairy barn, and several machine sheds and smaller agricultural buildings. The residence is a circa-1850 one-and-one-half-story side-gabled residence with vinyl siding, vinyl windows, and vinyl shutters.



Report Created: January 03, 2024

Physical The primary entrance is via a single-story entry porch with a hipped roof.

Description: The barns and outbuildings generally have metal roofs and

board-and-batten or clapboard siding. The ruin of a concrete block silo is

visible on the north side of the barn complex.

SIGNIFICANCE/HISTORY

Approx. Date 1820-1859

Range of

Construction:

Specific Date of ca. 1850

Construction (if

known):

Architect(s)/Buil

Statement of The farmstead at 5884 Quarry Road was established in the early nineteenth

Significance: century. By 1852, it was owned by J. Didaman and in the mid-1870s it was owned by O.H. Chapman. Desktop research did not reveal any associations which would lend historic significance sufficient to meet National Register Criteria A or B. Although there are several extant agricultural buildings of the nineteenth and early twentieth centuries, the residence has suffered from a loss of integrity of materials and therefore does not appear to meet National Register Criterion C.

Bibliography: Beers, D.G. 1875. Atlas of Madison County, New York. Pomeroy, Whitman & Co., Philadelphia, PA. Available at:

https://historicmapworks.com/Atlas/US/7121/Madison+County+1875/New%2

Evans, G. 1853. Topographical Map of Madison County, New York. Anthony D. Byles, Publisher, Philadelphia, PA. Available at:

https://www.loc.gov/resource/g3803m.la000516/ (Accessed December

2023).

SURVEYOR RECOMMENDATION

Proposed Not Eligible



Report Created: January 03, 2024

Eligibility: Not Eligible

Proposed Historic District:

SURVEY INFORMATION

Survey Project Historic Resources Survey, Hoffman Falls Wind Project, Towns of Fenner,

Name: Nelson, Smithfield, and Eaton, Madison County, New York

Survey Project 23SR00571

Number:



Report Created: January 03, 2024



View northeast



view northeast



View east



Residence, west and south elevations



Report Created: January 03, 2024

3935 RIPPLETON RD, Cazenovia

USN: 05302.000036

Property Name: NILES FARMHOUSE

Historic Property Niles Farmhouse

Name:

Address: 3935 RIPPLETON RD

Municipality: Cazenovia

County: Madison

Zip: 13035

Parcel ID: 94.-1-29

Lat/Long: 42.9135, -75.8679



DESCRIPTION

Current Use: Domestic

Historic Use: Domestic, Agriculture/Subsistence

Materials: <Foundation> - Stone <Walls> - Wood <Roof> - Asphalt

Architectural Federal

Classification:

Outbuildings / Barn

Landscape

Features:

Alterations:

Physical No changes to the property were observed, with the exception of the

Description: removal of shutters which were present when the property was listed in the

S/NRHP.

SIGNIFICANCE/HISTORY



Report Created: January 03, 2024

Approx. Date 1750-1819

Range of Construction:

Specific Date of c. 1807

Construction (if

known):

Architect(s)/Buil

Statement of No new areas of significance were identified. No change in S/NRHP status

Significance: is recommended for the Niles Farmhouse.

Bibliography: Todd, Nancy. 1987. Building-Structure Inventory Form - Niles Farmhouse,

Component #2. Accessed via New York Cultural Resources Information System at https://cris.parks.ny.gov/Default.aspx (Accessed December

2023).

SURVEYOR RECOMMENDATION

Proposed Listed

Eligibility:

Proposed

Historic District:

SURVEY INFORMATION

Survey Project Historic Resources Survey, Hoffman Falls Wind Project, Towns of Fenner,

Name: Nelson, Smithfield, and Eaton, Madison County, New York

Survey Project 23SR00571

Number:



Report Created: January 03, 2024



Niles Farmhouse, facing southwest



Niles Farmhouse, facing southwest



Report Created: January 03, 2024

Rippleton Road, Cazenovia

USN:

Property Name: Rippleton Schoolhouse

Historic Property Rippleton Schoolhouse

Name:

Address: Rippleton Road

Municipality: Cazenovia

County: Madison

Zip: 13035

Parcel ID:

Lat/Long: 42.9208, -75.8630



DESCRIPTION

Current Use: Recreation and Culture

Historic Use: Education

Materials: <Foundation> - No Data <Walls> - No Data <Roof> - No Data

Architectural Classification:

Outbuildings / Landscape Features:

Alterations: 1884 - addition of wall dormer, new windows

Physical No alterations to the Rippleton Schoolhouse were observed during fieldwork

Description: so no updates are needed to CRIS records.

SIGNIFICANCE/HISTORY

Approx. Date 1750-1819



Report Created: January 03, 2024

Range of 1750-1819

Construction:

Specific Date of 1814

Construction (if

known):

Architect(s)/Buil

Statement of The Rippleton Schoolhouse was individually listed under Criterion A

Significance: (Education) and Criterion C (Architecture). No additional areas of

significance or eligibility were suggested by the fieldwork.

Bibliography: Peckham, Mark. 1998. National Register of Historic Places Registration

Form: Rippleton Schoolhouse.

SURVEYOR RECOMMENDATION

Proposed Listed

Eligibility:

Proposed Cazenovia Village Historic District

Historic District:

SURVEY INFORMATION

Survey Project Historic Resources Survey, Hoffman Falls Wind Project, Towns of Fenner,

Name: Nelson, Smithfield, and Eaton, Madison County, New York

Survey Project 23SR00571

Number:



Report Created: January 03, 2024



South elevation



Report Created: January 03, 2024

3957 Rippleton Road, Cazenovia

USN: 05302.000034

Property Name: Old Trees

Historic Property Old Trees

Name:

Address: 3957 Rippleton Road

Municipality: Cazenovia

County: Madison

Zip: 13035

Parcel ID:

Lat/Long: 42.9179, -75.8728



DESCRIPTION

Current Use: Domestic, Agriculture/Subsistence

Historic Use: Domestic, Agriculture/Subsistence

Materials: <Foundation> - Stone <Walls> - Wood <Roof> - Asphalt

Architectural ColonialRevival

Classification:

Outbuildings / Barn, Garage or Carriage House

Landscape Features:

Alterations: Major alterations to original materials and configuration in 1937. Additional

alterations in the 1980s.

Physical The primary resource of Old Trees was not visible from the public

Description: right-of-way. However, according to a previous survey form, the primary

resource is a c. 1917 two-story Rustic lodge capped by a cross gable roof with Georgian Revival alterations that date to c. 1937. The property includes



Report Created: January 03, 2024

Physical three additional contributing buildings all dating to c. 1917: a guest cottage, **Description:** carriage house, and equipment barn located to the southeast of the primary dwelling. Based on aerial imagery, the house and contributing buildings are all extant.

SIGNIFICANCE/HISTORY

Approx. Date 1890-1919

Range of Construction:

Specific Date of c. 1917

Construction (if known):

Architect(s)/Buil

Statement of Old Trees was listed on the S/NRHP in 1991 with significance under

Significance: Criterion A for Social History and Criterion C for Architecture. The period of

significance is defined as 1917-1937.

Bibliography: LaFrank, Kathleen. 1991. National Register of Historic Places Nomination

Form - Old Trees. Accessed via New York Cultural Resources Information System (CRIS). Available at https://cris.parks.ny.gov/Default.aspx (accessed

December 2023).

SURVEYOR RECOMMENDATION

Proposed Listed

Eligibility:

Proposed

Historic District:

SURVEY INFORMATION

Survey Project Historic Resources Survey, Hoffman Falls Wind Project, Towns of Fenner,

Name: Nelson, Smithfield, and Eaton, Madison County, New York

Survey Project 23SR00571



Report Created: January 03, 2024

Number: 23SR00571



Report Created: January 03, 2024



Old Trees, driveway (property not visible from public ROW), looking northwest



Report Created: January 03, 2024

4046 RIPPLETON ROAD, Cazenovia

USN: 05302.000043

Property Name: MEADOWS FARM COMPLEX

Historic Property Meadows Farm Complex

Name:

Address: 4046 RIPPLETON ROAD

Municipality: Cazenovia

County: Madison

Zip: 13035

Parcel ID: 106.-1-23.31

Lat/Long: 42.9198, -75.8623



DESCRIPTION

Current Use: Domestic, Agriculture/Subsistence, Commerce/Trade

Historic Use: Domestic, Agriculture/Subsistence

Materials: <Foundation> - Stone <Walls> - Wood <Roof> - Asphalt

Architectural QueenAnne

Classification:

Outbuildings / Barn, Garage_or_Carriage_House

Landscape Features:

Alterations: Large, two-story rear addition.

Physical The primary resource of the Meadows Farm Complex is a c. 1900 two-story

Description: Queen Anne-style farmhouse with Stick-style elements measuring two bays

wide and four bays deep. The house rests on a stone foundation and is capped by a cross gable roof covered in asphalt shingle. The form of the house comprises a two-story projecting gable with a two-story addition



Report Created: January 03, 2024

Physical capped by a side gable roof with an integral porch attached to the northeast

Description: (side) elevation. There is ornamentation in the gable ends. The house is covered in clapboard siding on the first story with cedar shake style wood shingle in the second story. The stories are delineated by a slightly flared overhanging eaves. Fenestration consists of replacement vinyl sash sixteen-over-one windows and fixed multi-pane windows. A two-story addition is attached to the rear (southeast) elevation.

A secondary c. 1810 Hall and Parlor farmhouse is located to the southwest of the main farmhouse. A large mid-to-late-nineteenth century dairy barn complex is located to the south of the main farmhouse.

SIGNIFICANCE/HISTORY

Approx. Date 1890-1919

Range of Construction:

Specific Date of c. 1900

Construction (if

known):

Architect(s)/Buil

Statement of The Meadows Farm Complex was listed on the S/NRHP in 1987 and is **Significance**: significant under Criterion A for its association with Agriculture in Madison

County. The property is also significant under Criterion C for Architecture as it contains an excellent example of a Victorian-era Queen Anne farmhouse,

a Federal-era guesthouse/farmhouse, and a complement of intact

mid-to-late-nineteenth century agricultural buildings.

Bibliography: Todd, Nancy. Building-Structure Inventory Form - Meadows Farm Complex,

Component #16.

SURVEYOR RECOMMENDATION

Proposed Listed

Eligibility:



Report Created: January 03, 2024

Proposed Historic District:

SURVEY INFORMATION

Survey Project Historic Resources Survey, Hoffman Falls Wind Project, Towns of Fenner,

Name: Nelson, Smithfield, and Eaton, Madison County, New York

Survey Project 23SR00571

Number:



Report Created: January 03, 2024



Meadows Farm Complex, primary farmhouse, facing northeast



Meadows Farm Complex, c. 1810 guesthouse, facing southeast



Meadows Farm Complex, dairy barn, facing southeast



Report Created: January 03, 2024

6096 Rocks Road, Eaton

USN:

Property Name:

Historic Property

Name:

Address: 6096 Rocks Road

Municipality: Eaton

County: Madison

Zip: 13409

Parcel ID:

Lat/Long: 42.9227, -75.6034



DESCRIPTION

Current Use: Domestic

Historic Use: Domestic

Materials: <Foundation> - Stone <Walls> - Synthetics <Roof> - Asphalt

Architectural Italianate

Classification:

Outbuildings /

Landscape

Features:

Alterations: Re-sided, some window replacement, entry alteration

Physical 6096 Rocks Road is a two-story, Italianate-style residence with a slightly

Description: shorter wing that forms an asymmetrical plan. The foundation is stone and

the siding has been replaced with wood shingles. The flat roofs of the main

volume and wing have wide eaves supported by scrolled brackets; the

single-story porch in the ell also has a bracketed roofline. Some



Report Created: January 03, 2024

Physical two-over-two wood sash are found on the first floor, while the remaining **Description:** windows have one-over-one replacements. The window hoods are adorned

with bracketed pediments. The front entry has been altered to include a simple, gabled porch. The property includes several early-twentieth century equipment sheds.

SIGNIFICANCE/HISTORY

Approx. Date 1860-1889

Range of

Construction:

Specific Date of

Construction (if

known):

Architect(s)/Buil

Statement of Despite some alterations, the house at 6096 Rocks Road is legible as an

Significance: Italianate residence, retaining its form, massing, its side porch, some of its

windows, and its decorative elements. It therefore has sufficient integrity to convey its eligibility to the National Register of Historic Places under

Criterion C.

Bibliography:

SURVEYOR RECOMMENDATION

Proposed Eligible

Eligibility:

Proposed

Historic District:

SURVEY INFORMATION

Survey Project Historic Resources Survey, Hoffman Falls Wind Project, Towns of Fenner,

Name: Nelson, Smithfield, and Eaton, Madison County, New York

Survey Project 23SR00571



Report Created: January 03, 2024

Number: 23SR00571



Report Created: January 03, 2024







East and north elevations



House and sheds



North and west elevations



Report Created: January 03, 2024

6102 Rocks Road, Eaton

USN:

Property Name: Pratts Hollow United Methodist Church

Historic Property Pratts Hollow United Methodist Church

Name:

Address: 6102 Rocks Road

Municipality: Eaton

County: Madison

Zip: 13409

Parcel ID: 100.15-1-4

Lat/Long: 42.9226, -75.6030



DESCRIPTION

Current Use: Religion

Historic Use: Religion

Materials: <Foundation> - Stone <Walls> - Wood <Roof> - Metal

Architectural GreekRevival

Classification:

Outbuildings / Landscape Features:

Alterations: Some replacement siding

Physical The resource is a c. 1850 Greek Revival church clad in clapboard siding and

Description: resting on a cut stone foundation. The front gable roof is covered in standing

seam metal and the north (front) elevation includes a pedimented gable and a square tower decorated with pilasters and a simple entablature below the bell tower. A simple entablature also decorates the roofline below the gables



Report Created: January 03, 2024

Physical and eaves. The central entrance includes a door surround of pilasters **Description:** supporting an unadorned entablature. The windows were covered with wood shutters at the time of survey.

SIGNIFICANCE/HISTORY

Approx. Date 1820-1859

Range of Construction:

Specific Date of c. 1850

Construction (if

known):

Architect(s)/Buil

Statement of The Pratts Hollow United Methodist Church retains integrity (including

Significance: location, design, setting, materials, workmanship, feeling, and association)

and is associated with the early settlement history of Pratts Hollow (settled c. 1810) and is eligible for listing in the NRHP under Criterion A in the area of

Community Development/Planning and Exploration/Settlement.

Bibliography:

SURVEYOR RECOMMENDATION

Proposed Eligible

Eligibility:

Proposed

Historic District:

SURVEY INFORMATION

Survey Project Historic Resources Survey, Hoffman Falls Wind Project, Towns of Fenner,

Name: Nelson, Smithfield, and Eaton, Madison County, New York

Survey Project 23SR00571

Number:



Report Created: January 03, 2024



Pratts Hollow United Methodist Church, looking southwest



Pratts Hollow United Methodist Church, looking southeast



Report Created: January 03, 2024

North of Route 20, Nelson

USN:

Property Name: Tog Hill Cemetery

Historic Property Name:

Address: North of Route 20

Municipality: Nelson

County: Madison

Zip: 13035

Parcel ID:

Lat/Long: 42.9137, -75.7508



DESCRIPTION

Current Use:

Historic Use:

Materials: <Foundation> - No Data <Walls> - No Data <Roof> - No Data

Architectural Classification:

Outbuildings / other

Landscape Features:

Alterations:

Physical Tog Hill Cemetery is a cemetery of less than one acre with an estimated 14 **Description:** burials. The cemetery is located on a slight rise to the north of Route 20 and

is surrounded by woods on all sides. The gravestones are simple markers denoting the burials of early settlers of the region, primarily those with the

surnames of Clark, Whitney, Blakeman.



Report Created: January 03, 2024

SIGNIFICANCE/HISTORY

Approx. Date 1750-1819

Range of Construction:

Specific Date of ca. 1812

Construction (if

known):

Architect(s)/Buil

Statement of The Tog Hill Cemetery is significant for its association with the early

Significance: settlement of Cazenovia and is therefore eligible for the S/NRHP under

Criterion A in the area of Exploration/Settlement. The cemetery does not contain funerary characteristics that possess architectural or artistic significance, and is therefore not recommended eligible under Criterion C.

The cemetery meets Criteria Consideration D.

Bibliography: Find A Grave. 2023. "Tog Hill Cemetery." Added July 13, 2009. Tog Hill

Cemetery in Nelson, New York - Find a Grave Cemetery. Accessed

December 2023.

SURVEYOR RECOMMENDATION

Proposed Eligible

Eligibility:

Proposed

Historic District:

SURVEY INFORMATION

Survey Project Historic Resources Survey, Hoffman Falls Wind Project, Towns of Fenner,

Name: Nelson, Smithfield, and Eaton, Madison County, New York

Survey Project 23SR00571

Number:



Report Created: January 03, 2024

IMAGES





Photo 1 Photo 2



Report Created: January 03, 2024

6051 Sherburne Road, Eaton

USN:

Property Name: New York, Ontario, and Western

Railroad - Eaton Station

Historic Property Eaton Station

Name:

Address: 6051 Sherburne Road

Municipality: Eaton

County: Madison

Zip: 13334

Parcel ID: 136.-1-59

Lat/Long: 42.8552, -75.5978



DESCRIPTION

Current Use: Domestic

Historic Use: Transportation

Materials: <Foundation> - Stone <Walls> - Wood <Roof> - Metal

Architectural GothicRevival

Classification:

Outbuildings /

Landscape

Features:

Alterations:

Physical Eaton Station is a one-and-a-half-story c. 1860 Gothic Revival-style former

Description: railroad depot associated with the New York, Ontario, and Western Railroad (no longer extant). The building rests on a stacked stone foundation and is

covered in vertical board. The side gable roof is covered in standing seam



Report Created: January 03, 2024

Physical metal and includes overhanging eaves and gables decorated with brackets.

Description: Fenestration consists of fixed 12-pane wood sash windows. The depot has

been converted into a residence. A c. 1960 concrete block and clapboard

chicken house is located to the west of the depot.

SIGNIFICANCE/HISTORY

Approx. Date 1860-1889

Range of

Construction:

Specific Date of c. 1860

Construction (if

known):

Architect(s)/Buil

Statement of Eaton Station was constructed c. 1860 for the New York, Ontario, and

Significance: Western Railroad is significant under Criterion A for its association with

history of Transportation in Madison County. Although the station has been converted into a residence, the resource retains integrity of location, design, materials, and workmanship. The railroad ceased operations in 1957 and

the tracks were removed in the late twentieth century.

Bibliography:

SURVEYOR RECOMMENDATION

Proposed Eligible

Eligibility:

Proposed

Historic District:

SURVEY INFORMATION

Survey Project Historic Resources Survey, Hoffman Falls Wind Project, Towns of Fenner,

Name: Nelson, Smithfield, and Eaton, Madison County, New York

Survey Project 23SR00571



Report Created: January 03, 2024

Number: 23SR00571



Report Created: January 03, 2024



Eaton Station, looking southeast



Eaton Station, looking northeast



Eaton Station, chicken house, looking northwest



Report Created: January 03, 2024

3883 Stone Quarry Road, Cazenovia

USN:

Property Name: Dorothy Riester House & Studio

Historic Property Dorothy Riester House and Studio

Name: (aka Hilltop)

Address: 3883 Stone Quarry Road

Municipality: Cazenovia

County: Madison

Zip: 13035

Parcel ID:

Lat/Long: 42.9117, -75.8348



DESCRIPTION

Current Use: Recreation and Culture, Education

Historic Use: Domestic, Recreation and Culture

Materials: <Foundation> - Concrete <Walls> - Concrete, Wood <Roof> - Asphalt

Architectural other

Classification:

Outbuildings / Statuary Sculpture or Monument, Garage or Carriage House, other

Landscape Features:

Alterations:

Physical The Dorothy Riester House and Studio (aka Hilltop) is a non-profit

Description: contemporary art space and recreational area located atop a small hill. The

primary resource is a c. 1958 A-frame dwelling constructed partially of concrete block and vertical board. The front gable roof overhangs slightly on the northwest (front) elevation. The northwest elevation includes a central



Report Created: January 03, 2024

Physical entrance and a second story balcony. Fenestration consists of fixed **Description:** windows. Two one-story lateral wings are attached to the northeast (side) and southwest (side) elevations. A c. 1960 barn is located to the west of the primary dwelling. A c. 1991 A-frame visitors center is attached to the barn. A c. 1991 shed is located to the south of the barn and visitors center.

SIGNIFICANCE/HISTORY

Approx. Date 1945-1969

Range of

Construction:

Specific Date of c. 1958

Construction (if

known):

Architect(s)/Buil

Statement of The Dorothy Riester House and Studio (aka Hilltop) was listed on the Significance: S/NRHP in 2014. The resource was constructed c. 1958 for local sculptor,

preservationist, and educator Dorothy Riester and her husband Bob. Riester lived and worked at Hilltop for over 40 years until 1991 when she and her husband founded the Stone Quarry Hill Art Park, a non-profit art space and natural area dedicated to education and conservation. The Riesters eventually gifted the entire property for the space. The site retains sufficient integrity (including location, design, setting, materials, workmanship, feeling, and association) to convey its significance under Criterion A for its association with Community Planning/Development and Art in Madison County.

Bibliography: Historic Artists Homes and Studios. 2024. "Dorothy Riester Home and

Studio." Available at

https://artistshomes.org/site/dorothy-riester-house-and-studio (Accessed

December 2023).

SURVEYOR RECOMMENDATION

Proposed Eligible



Report Created: January 03, 2024

Eligibility: Eligible

Proposed Historic District:

SURVEY INFORMATION

Survey Project Historic Resources Survey, Hoffman Falls Wind Project, Towns of Fenner,

Name: Nelson, Smithfield, and Eaton, Madison County, New York

Survey Project 23SR00571

Number:



Report Created: January 03, 2024

IMAGES



Dorothy Riester House and Studio (aka Hilltop), primary dwelling, facing southwest Hilltop), primary dwelling, facing northwest



Dorothy Riester House and Studio (aka



Dorothy Riester House and Studio (aka Hilltop), visitors center and barn, facing northeast



Dorothy Riester House and Studio (aka Hilltop), shed, facing southeast



Report Created: January 03, 2024

North of 5936 Streeter Road, Stockbridge

USN:

Property Name: Brown Family Cemetery

Historic Property

Name:

Address: North of 5936 Streeter Road

Municipality: Stockbridge

County: Madison

Zip: 13409

Parcel ID:

Lat/Long: 42.9351, -75.6050



DESCRIPTION

Current Use:

Historic Use: Funerary

Materials: <Foundation> - No Data <Walls> - No Data <Roof> - No Data

Architectural

Classification:

Outbuildings /

Landscape

Features:

Alterations:

Physical Brown Family Cemetery is a cemetery of less than one tenth of an acre with

Description: no visible aboveground grave markers. It is located directly north of a

late-twentieth-century Ranch-style residence on the site of the former Brown

farmstead.

SIGNIFICANCE/HISTORY



Report Created: January 03, 2024

Approx. Date 1750-1819

Range of Construction:

Specific Date of ca. 1812

Construction (if known):

Architect(s)/Buil

Statement of The property upon which the Brown Family Cemetery is located was part of **Significance:** a farmstead owned by E. Brown in the mid-nineteenth century, which is no

longer extant. The cemetery reportedly had 12 burials dating from 1812 to 1860, which were relocated in the late nineteenth century to Oakwood Cemetery in Chittenango. Due to the lack of visibility of aboveground grave markers and uncertainty regarding the presence of burials, the Brown Family Cemetery could not be evaluated in terms of S/NRHP eligibility criteria.

Bibliography: Evans, G. 1853. Topographical Map of Madison County, New York. Anthony

D. Byles, Publisher, Philadelphia, PA. Available at:

https://www.loc.gov/resource/g3803m.la000516/ (Accessed December

2023).

Find A Grave. 2023. "Brown Family Cemetery." Added December 29, 2009. Available at:

https://www.findagrave.com/cemetery/2336138/brown-family-cemetery (Accessed December 2023).

SURVEYOR RECOMMENDATION

Proposed Undetermined

Eligibility:

Proposed

Historic District:

SURVEY INFORMATION

Survey Project Historic Resources Survey, Hoffman Falls Wind Project, Towns of Fenner,



Report Created: January 03, 2024

Name: Nelson, Smithfield, and Eaton, Madison County, New York

Survey Project 23SR00571

Number:



Report Created: January 03, 2024

IMAGES





View south View southwest



Report Created: January 03, 2024

SW of the intersection of Route 26 and Route 46, Eaton

USN:

Property Name: Leland Pond Reservoir & Feeder

Canal

Historic Property Leland Pond Reservoir & Feeder

Name: Canal

Address: SW of the intersection of Route 26 and

Route 46

Municipality: Eaton

County: Madison

Zip: 13346

Parcel ID:

Lat/Long: 42.8742, -75.5729



DESCRIPTION

Current Use: RecreationandCulture

Historic Use: Recreation and Culture, Industry/Processing/Extraction

Materials: <Foundation> - No Data <Walls> - No Data <Roof> - No Data

Architectural NoStyle

Classification:

Outbuildings / Walls or Fences

Landscape Features:

Alterations:

Physical The Leland Pond Reservoir & Feeder Canal was constructed c. 1830 for the

Description: Chenango Canal which connected to the Erie Canal at Utica. The resource

consists of and upper and lower pond connected by a dike with a concrete



Report Created: January 03, 2024

Physical culvert. A c. 1875 octagonal brick valve house controls the waterflow. The **Description:** contributing resources of the dam include the dam, reservoir, feeder canal, valve house. The concrete culvert is non-contributing.

SIGNIFICANCE/HISTORY

Approx. Date 1820-1859

Range of Construction:

Specific Date of c. 1830

Construction (if

known):

Architect(s)/Buil

Statement of The Leland Pond Reservoir & Feeder Canal was constructed c. 1830 in

Significance: support of a larger system of reservoirs and feeder canals to support the

Erie Canal at Utica. As was the case with the majority of early nineteenth-century canals, the system was abandoned in 1878 after competition from railroads made the canal system obsolete. However, the Leland Pond Reservoir & Feeder Canal has been determined by NYSHPO to meet National Register Criterion A in the areas of Transportation and Community Planning and Development. The canal is also significant under Criterion C in the area of Engineering as it embodies the distinctive

characteristics of the construction of the canal system in the 1830s.

Bibliography: Finelli, James. 2020. Resource Evaluation - Leland Pond Reservoir &

Feeder Canal. Accessed via New York Cultural Resources Information System (CRIS). Available at https://cris.parks.ny.gov/Default.aspx

(Accessed December 2023).

SURVEYOR RECOMMENDATION

Proposed Eligible

Eligibility:

Proposed

Historic District:



Report Created: January 03, 2024

SURVEY INFORMATION

Survey Project Historic Resources Survey, Hoffman Falls Wind Project, Towns of Fenner,

Name: Nelson, Smithfield, and Eaton, Madison County, New York

Survey Project 23SR00571

Number:



Report Created: January 03, 2024

IMAGES



View across Leland Pond



View across Leland Pond



View across Leland Pond



Report Created: January 03, 2024

Opposite 3845 Thomas Road, Nelson

USN:

Property Name: Nelson Cemetery

Historic Property

Name:

Address: Opposite 3845 Thomas Road

Municipality: Nelson

County: Madison

Zip: 13035

Parcel ID:

Lat/Long: 42.9103, -75.7976



DESCRIPTION

Current Use:

Historic Use:

Materials: <Foundation> - No Data <Walls> - No Data <Roof> - No Data

Architectural Classification:

Outbuildings / other

Landscape Features:

Alterations:

Physical Nelson Cemetery is an approximately 1.8-acre cemetery with an estimated

Description: 611 burials. The cemetery is located on the south side of Thomas Road

northeast of 3845 Thomas Road and is surrounded by woods on all sides except for the frontage along Thomas Road. The grave markers face west in organized rows and exhibit decorative nineteenth century motifs such as



Report Created: January 03, 2024

Physical willows and urns, among other more modern motifs.

Description:

SIGNIFICANCE/HISTORY

Approx. Date 1750-1819

Range of Construction:

Specific Date of ca. 1813

Construction (if known):

Architect(s)/Buil

Statement of The Nelson Cemetery is significant for its association with the early

Significance: settlement of Cazenovia and is therefore eligible for the S/NRHP under

Criterion A in the area of Exploration/Settlement. Further, the cemetery contains an array of funerary monuments from the early-nineteenth through the twentieth century that possess artistic significance, and is therefore eligible under Criterion C in the area of Art. The cemetery meets Criteria

Consideration D.

Bibliography: Find A Grave. 2023. "Nelson Cemetery." Added January 1, 2000. Nelson

Cemetery in Nelson, New York - Find a Grave Cemetery. Accessed

December 2023.

SURVEYOR RECOMMENDATION

Proposed Eligible

Eligibility:

Proposed

Historic District:

SURVEY INFORMATION

Survey Project Historic Resources Survey, Hoffman Falls Wind Project, Towns of Fenner,

Name: Nelson, Smithfield, and Eaton, Madison County, New York



Report Created: January 03, 2024

Survey Project 23SR00571 Number:



Report Created: January 03, 2024

IMAGES





Photo 2 Photo 3



Photo 1



Report Created: January 03, 2024

To the SE of 2723 River Road, Eaton

USN:

Property Name: Poor Farm Cemetery

Historic Property Poor Farm Cemetery

Name:

Address: To the SE of 2723 River Road

Municipality: Eaton

County: Madison

Zip: 13334

Parcel ID:

Lat/Long: 42.8454, -75.6056



DESCRIPTION

Current Use: Landscape

Historic Use: Domestic, Agriculture/Subsistence

Materials: <Foundation> - No Data <Walls> - No Data <Roof> - No Data

Architectural Classification:

Outbuildings / Statuary Sculpture or Monument

Landscape Features:

Alterations:

Physical The Poor Farm Cemetery is a cemetery of less than one acre containing **Description**: approximately 24 known burials with no headstones or markers and located

in an open field.

SIGNIFICANCE/HISTORY



Report Created: January 03, 2024

Approx. Date 1820-1859

Range of Construction:

Specific Date of c. 1825

Construction (if

known):

Architect(s)/Buil

Statement of The cemetery was established c. 1825 for the Madison County Poor Farm **Significance**: (later the Madison County Almshouse and Gerrit Smith Infirmary), located

immediately to the north. The cemetery meets is a contributing site to the Madison County Almshouse, which meets National Register Criterion A in the area of Health/Medicine as an example of an early twentieth-century institutional complex in Madison County. The cemetery may also meet Criterion D for its potential to yield information about the individuals who

lived at the Poor Farm.

Bibliography:

SURVEYOR RECOMMENDATION

Proposed Eligible

Eligibility:

Proposed

Historic District:

SURVEY INFORMATION

Survey Project Historic Resources Survey, Hoffman Falls Wind Project, Towns of Fenner,

Name: Nelson, Smithfield, and Eaton, Madison County, New York

Survey Project 23SR00571

Number:



Report Created: January 03, 2024

IMAGES



Poor Farm Cemetery, monument, looking southwest



Poor Farm Cemetery, overview, looking southwest



Poor Farm Cemetery, overview, looking southeast



Report Created: January 03, 2024

Trew Hill Road, Stockbridge

USN:

Property Name: Cummings Cemetery (Trew Hill

Cemetery)

Historic Property Cummings Cemetery

Name:

Address: Trew Hill Road

Municipality: Stockbridge

County: Madison

Zip: 13409

Parcel ID:

Lat/Long: 42.9485, -75.5649



DESCRIPTION

Current Use: Funerary

Historic Use: Funerary

Materials: <Foundation> - No Data <Walls> - No Data <Roof> - No Data

Architectural Classification:

Outbuildings / Statuary_Sculpture_or_Monument

Landscape Features:

Alterations:

Physical Cummings Cemetery is a small rural burial ground with approximately 40

Description: markers. It occupies a narrow strip of land along Trew Hill Road on the

former farm of the LaMunion and Cummings families. The earliest stone dates to 1823 and the most recent stone dates to 1910. The spacing of the



Report Created: January 03, 2024

Physical scattered stones suggest the presence of unmarked graves.

Description:

SIGNIFICANCE/HISTORY

Approx. Date 1820-1859

Range of

Construction:

Specific Date of Ca. 1823

Construction (if

known):

Architect(s)/Buil

Statement of Cummings Cemetery appears to meet National Register Criterion A in the

Significance: area of Exploration/Settlement for its association with the

early-nineteenth-century development of the Town of Stockbridge.

Bibliography: Find A Grave. 2023. "Trew Hill Road Cemetery." Added January 1, 2000.

Available at:

https://www.findagrave.com/cemetery/64314/trew-hill-road-cemetery

(Accessed December 2023.)

SURVEYOR RECOMMENDATION

Proposed Eligible

Eligibility:

Proposed

Historic District:

SURVEY INFORMATION

Survey Project Historic Resources Survey, Hoffman Falls Wind Project, Towns of Fenner,

Name: Nelson, Smithfield, and Eaton, Madison County, New York

Survey Project 23SR00571

Number:



Report Created: January 03, 2024

IMAGES



South end of cemetery



Miscellaneous markers



Miscellaneous markers



View southwest



Report Created: January 03, 2024



View west



Report Created: January 03, 2024

Tuscarora Road at Erieville Road, Nelson

USN:

Property Name: NYS Canal System: Erieville Reservoir

& Dam

Historic Property NYS Canal System: Erieville Reservoir

Name: & Dam

Address: Tuscarora Road at Erieville Road

Municipality: Nelson

County: Madison

Zip: 13061

Parcel ID:

Lat/Long: 42.8663, -75.7588



DESCRIPTION

Current Use: Recreation and Culture

Historic Use: Transportation

Materials: <Foundation> - No Data <Walls> - No Data <Roof> - No Data

Architectural NoStyle

Classification:

Outbuildings / Walls or Fences, Statuary Sculpture or Monument

Landscape

Features:

Alterations:

Physical The Erieville Reservoir (also known as Tuscarora Lake) was constructed in

Description: 1850 as a feeder dam for the Erie Canal. The dam elevation is 1,600 feet

making it the highest in New York. It covers an area of 308 acres with 4.7 miles of shoreline. The dam is 1.3 miles long with a maximum depth of 40



Report Created: January 03, 2024

Physical feet. The dam appurtenances include a valve house and spillway. A small **Description:** cemetery (Erieville Reservoir Cemetery) is located in the southwest quadrant of the dam.

SIGNIFICANCE/HISTORY

Approx. Date 1820-1859

Range of Construction:

Specific Date of c. 1850

Construction (if

known):

Architect(s)/Buil

Statement of The Erieville Reservoir dam was constructed in 1850 to supply a feeder Significance: canal for the Erie Canal and was later used as a recreational waterbody which helped to promote the development of communities in the vicinity of the reservoir. As part of the Erie Canal system, the Erieville Reservoir was determined to be eligible for S/NRHP listing in 1993. It was also determined to be individually eligible for S/NRHP listing in 2023. The Erieville Reservoir meets National Register Criterion A for its association with Community Planning/Development in Madison County. The resource is also significant under Criterion C in the area of Engineering as it represents a distinctive type, period, and method of construction related to dam and canal construction, specifically the Erie Canal, in the mid-nineteenth century. The reservoir also meets Criterion D for its potential to yield important information related to prehistory or history.

Bibliography: New York State Department of Environmental Conservation (NY DEC). 2023. "Tuscarora Lake." Availalble at https://dec.ny.gov/places/tuscarora-lake (Accessed December 2023).

> NYSHPO. 2023. Eligibility Evaluation for USN 05312.000037. Available at https://cris.parks.ny.gov (Accessed January 2024).

SURVEYOR RECOMMENDATION



Report Created: January 03, 2024

Proposed Eligible

Eligibility:

Proposed

Historic District:

SURVEY INFORMATION

Survey Project Historic Resources Survey, Hoffman Falls Wind Project, Towns of Fenner,

Name: Nelson, Smithfield, and Eaton, Madison County, New York

Survey Project 23SR00571

Number:



Report Created: January 03, 2024

IMAGES



NYS Canal System: Erieville Reservoir & Dam, looking southeast



NYS Canal System: Erieville Reservoir & Dam, looking east



NYS Canal System: Erieville Reservoir & Dam, looking northeast



Report Created: January 03, 2024

2364 & 2392 US 20, Cazenovia

USN:

Property Name: 2364 & 2392 US 20 Historic District

Historic Property Homedale and Brown's Cottages

Name:

Address: 2364 & 2392 US 20

Municipality: Cazenovia

County: Madison

Zip: 13035

Parcel ID:

Lat/Long: 42.9241, -75.8392



DESCRIPTION

Current Use:

Historic Use: RecreationandCulture,Commerce/Trade

Materials: <Foundation> - No Data <Walls> - No Data <Roof> - No Data

Architectural

Classification:

Outbuildings /

Landscape

Features:

Alterations: Removed between 2017 and 2019

Physical The cottage complexes at 2390-2392 and 2364 US 20 have been

Description: demolished and replaced by a grocery store and parking lot.

SIGNIFICANCE/HISTORY

Approx. Date 1920-1944



Report Created: January 03, 2024

Range of 1920-1944

Construction:

Specific Date of

Construction (if known):

Architect(s)/Buil

Statement of The Homedale and Brown's Cottages Historic District is no longer eligible for

Significance: the National Register of Historic Places as the resources have been

demolished.

Bibliography:

SURVEYOR RECOMMENDATION

Proposed Not Eligible - Demolished

Eligibility:

Proposed

Historic District:

SURVEY INFORMATION

Survey Project Historic Resources Survey, Hoffman Falls Wind Project, Towns of Fenner,

Name: Nelson, Smithfield, and Eaton, Madison County, New York

Survey Project 23SR00571

Number:



Report Created: January 03, 2024

IMAGES



West elevation of new grocery store.



East elevation of new grocery store



Parking lot, facing west.



Report Created: January 03, 2024

3258 US 20, Nelson

USN:

Property Name: Covell/Gaige House

Historic Property Name:

Address: 3258 US 20

Municipality: Nelson

County: Madison

Zip: 13035

Parcel ID:

Lat/Long: 42.9170, -75.7773



DESCRIPTION

Current Use: Domestic

Historic Use: Domestic, Agriculture/Subsistence

Materials: <Foundation> - Stone <Walls> - Wood <Roof> - No Data

Architectural Federal

Classification:

Outbuildings / Landscape Features:

Alterations: Rear addition and enclosed side entry

Physical The Covell/Gaige House at 3258 US 20 is a two store, side-gabled, framed **Description:** residence on a fieldstone foundation. The main volume is five bays wide and

two bays deep. Late Federal period details include the form and massing of the main volume, the simple band under the eave, and the classical entry. There is an enclosed entry addition on the east and a two-story rear addition



Report Created: January 03, 2024

Physical with a hipped roof. The windows are two-over-two wood sash, and there are **Description:** no windows on the first story of the west elevation. The centered entry has a flat-roofed porch supported by round columns that may have been added in the early twentieth century. There is an external concrete block chimney on the east end.

SIGNIFICANCE/HISTORY

Approx. Date 1820-1859

Range of

Construction:

Specific Date of Construction (if

known):

Architect(s)/Buil

Statement of The Covell/Gaige house was likely built in the late Federal period. Its early Significance: owner(s) are unknown but it was occupied by the Covell household and then by the Gaige (or Gage) households in the late nineteenth century and early twentieth centuries. The house is a representative example of Federal period architecture and has sufficient integrity of location, design, materials, and feeling to convey its eligibility to the National Register of Historic Places under Criterion C in the area of Architecture.

Bibliography:

SURVEYOR RECOMMENDATION

Proposed Eligible

Eligibility:

Proposed

Historic District:

SURVEY INFORMATION

Survey Project Historic Resources Survey, Hoffman Falls Wind Project, Towns of Fenner,



Report Created: January 03, 2024

Name: Nelson, Smithfield, and Eaton, Madison County, New York

Survey Project 23SR00571

Number:



Report Created: January 03, 2024

IMAGES



North and west elevations



East and north elevations



Report Created: January 03, 2024

3307 US 20, Nelson

USN:

Property Name: Sickle and Sheath Drover's

Tavern/James Store

Historic Property Sickle and Sheath Drover's

Name: Tavern/James Store

Address: 3307 US 20

Municipality: Nelson

County: Madison

Zip: 13035

Parcel ID:

Lat/Long: 42.9175, -75.7763



DESCRIPTION

Current Use: Domestic

Historic Use: Commerce/Trade

Materials: <Foundation> - Stone <Walls> - Wood <Roof> - Metal

Architectural Federal

Classification:

Outbuildings / Landscape

Features:

Alterations: Rear additions

Physical The Sickle and Sheath Drover's Tavern/James Store is a 6-bay,

Description: side-gabled, clapboard-sided building with multiple windows at different

levels on the second story, suggesting more than one period of construction. Some historic double-hung sash remain, while others have been replaced.



Report Created: January 03, 2024

Physical There are cornerboards and a delicate frieze board and cornice returns, **Description:** suggesting its Federal-period construction date. The first story includes a full-length canopy and three historic storefronts, two of which (eastern storefronts) have center doors and flanking multi-light windows, and the western storefront with a single door and single multi-light window. There is paneling under the storefront windows. The western storefront was constructed in the twentieth century. There is a rear wing set perpendicular to the main axis of the house, and several additions to the rear and east side.

SIGNIFICANCE/HISTORY

Approx. Date 1750-1819

Range of

Construction:

Specific Date of 1804

Construction (if

known):

Architect(s)/Buil

Statement of The Sickle and Sheath Drover's Tavern/James Store has sufficient integrity

Significance: to convey its eligibility to the National Register of Historic Places under Criterion A, for Community Development & Planning and Commerce, and Criterion C, Architecture. It was built in 1804 to serve drovers on the newly opened Cherry Valley Turnpike (US 20). It appears to have remained a tavern through most of the nineteenth century, until John James and his son purchased the building in 1874 for use as a store. The development of the two store fronts likely occurred at this time, with the third added in the twentieth century. The building remained a store until recently. It is currently the focus of a local preservation project. The building's eligibility is supported by its Federal period details and its setting and orientation at a major intersection on the turnpike.

Bibliography:

SURVEYOR RECOMMENDATION



Report Created: January 03, 2024

Proposed Eligible

Eligibility:

Proposed

Historic District:

SURVEY INFORMATION

Survey Project Historic Resources Survey, Hoffman Falls Wind Project, Towns of Fenner,

Name: Nelson, Smithfield, and Eaton, Madison County, New York

Survey Project 23SR00571

Number:



Report Created: January 03, 2024



View facing northwest



View facing northeast



Rear elevation



View facing northwest



Report Created: January 03, 2024

US Route 20, Morrisville

USN: 05348.000007

Property Name: Bicknell Hall

Historic Property Bicknell Hall

Name:

Address: US Route 20

Municipality: Morrisville

County: Madison

Zip: 13408

Parcel ID:

Lat/Long: 42.8983, -75.6416



DESCRIPTION

Current Use: Education

Historic Use: Domestic, Agriculture/Subsistence

Materials: <Foundation> - Stone <Walls> - Brick <Roof> - Metal

Architectural ColonialRevival

Classification:

Outbuildings /

Landscape

Features:

Alterations:

Physical Bicknell Hall is a two-story brick Classical Revival-style building with a

Description: rectangular plan and a hipped roof. The exterior consists of yellow brick with

articulated quoins atop a raised rock-faced random ashlar stone foundation.

The offset main entrance on the north elevation contains a double-leaf glazed wood door flanked by sidelights and surmounted by a transom and



Report Created: January 03, 2024

Physical entablature. Fenestration generally consists of paired non-historic

Description: one-over-one windows with transoms. A rear addition of more modest scale

echoes the primary exterior materials of the original volume and is

connected via a single-story hyphen.

SIGNIFICANCE/HISTORY

Approx. Date 1890-1919

Range of

Construction:

Specific Date of 1898

Construction (if

known):

Architect(s)/Buil

Statement of Bicknell Hall was constructed in 1898 as the Madison County Clerk's Office.

Significance: When the county seat was moved from Morrisville in 1909, the building

became one of the founding campus buildings of what is now known as the SUNY College of Agriculture and Technology at Morrisville. Bicknell Hall has been determined individually eligible for listing in the S/NRHP by NYSHPO under National Register Criteria A and C for its association with the development of SUNY Morrisville. It also appears to meet National Register Criteria A and C as a contributing building to the proposed SUNY College of

Agriculture and Technology at Morrisville Historic District.

Bibliography: NYSHPO. 2016. Eligibility Evaluation for USN 05348.000007. New York

State Office of Parks, Recreation and Historic Preservation. Available at:

https://cris.parks.ny.gov (Accessed December 2023).

SURVEYOR RECOMMENDATION

Proposed Eligible

Eligibility:

Proposed SUNY College of Agriculture and Technology at Morrisville Historic District

Historic District:



Report Created: January 03, 2024

SURVEY INFORMATION

Survey Project Historic Resources Survey, Hoffman Falls Wind Project, Towns of Fenner,

Name: Nelson, Smithfield, and Eaton, Madison County, New York

Survey Project 23SR00571

Number:



Report Created: January 03, 2024



North and east elevations



Detail, primary entrance



North and west elevations



Report Created: January 03, 2024

US Route 20, Morrisville

USN: 05348.000008

Property Name: Bailey Hall

Historic Property Bailey Hall

Name:

Address: US Route 20

Municipality: Morrisville

County: Madison

Zip: 13408

Parcel ID:

Lat/Long: 42.8981, -75.6403



DESCRIPTION

Current Use: Education

Historic Use: Education

Materials: <Foundation> - Concrete <Walls> - Brick <Roof> - Metal

Architectural ColonialRevival

Classification:

Outbuildings /

Landscape

Features:

Alterations:

Physical Bailey Hall is a two-story (plus finished basement) brick Georgian

Description: Revival-style academic building with a hipped roof with semi-circular dormer

windows. The exterior is of yellow brick with a raised brick foundation and stone water table. The primary elevation is symmetrically arranged, with brick piers delineating seven bays containing paired one-over-one windows.



Report Created: January 03, 2024

Physical The primary entrance is via a double-leaf glazed wood door surmounted by **Description:** a transom and set within an exaggerated Georgian Revival-style wood surround. A late-twentieth-century rear extension echoes the form and materials of the original volume and is connected via a two-story hyphen.

SIGNIFICANCE/HISTORY

Approx. Date 1890-1919

Range of

Construction:

Specific Date of begun 1918

Construction (if

known):

Architect(s)/Buil

Statement of Bailey Hall was constructed between 1918 and 1920 as one of the first

Significance: campus buildings for what is now known as the as SUNY College of

Agriculture and Technology at Morrisville. Bailey Hall has been determined individually eligible for listing in the S/NRHP by NYSHPO under National Register Criteria A and C for its association with the development of SUNY Morrisville. It also appears to meet National Register Criteria A and C as a contributing resource to the proposed SUNY College of Agriculture and

Technology at Morrisville Historic District.

Bibliography: NYSHPO. 2016. Eligibility Evaluation for USN 05348.000008. New York

State Office of Parks, Recreation and Historic Preservation. Available at:

https://cris.parks.ny.gov (Accessed December 2023).

SURVEYOR RECOMMENDATION

Proposed Eligible

Eligibility:

Proposed SUNY College of Agriculture and Technology at Morrisville Historic District

Historic District:

SURVEY INFORMATION



Report Created: January 03, 2024

Survey Project Historic Resources Survey, Hoffman Falls Wind Project, Towns of Fenner,

Name: Nelson, Smithfield, and Eaton, Madison County, New York

Survey Project 23SR00571

Number:



Report Created: January 03, 2024



East and north elevations



Rear addition, view south



North and west elevations



North elevation



Report Created: January 03, 2024

3261 US Route 20, Nelson

USN: 05312.000021

Property Name: Nelson Farms Country Store

Historic Property C.W. Covell Store & Post Office; W.R.

Name: Richards's Store

Address: 3261 US Route 20

Municipality: Nelson

County: Madison

Zip: 13035

Parcel ID:

Lat/Long: 42.9176, -75.7769



DESCRIPTION

Current Use: Commerce/Trade

Historic Use: Commerce/Trade

Materials: <Foundation> - No Data <Walls> - Wood <Roof> - Asphalt

Architectural

Classification:

Outbuildings /

Landscape

Features:

Alterations:

Physical The building at 3261 US Route 20 consists of a two-story circa-1860

Description: side-gable primary volume with a one-and-one-half-story wing, along with a

single-story gable-roofed rear addition with an irregular plan. The primary volume and wing are clad in wood clapboard siding and have simple wood freizes and gable returns. Fenestration generally consists of eight-over-eight



Report Created: January 03, 2024

Physical wood sash. The primary entrance is via a storefront on the south elevation **Description:** consisting of a glazed wood door flanked by divided-light storefront windows.

The entrance is sheltered by a non-historic single-story porch supported on simple wood posts. The former openings for loading bay doors at the second floor and attic level of the east elevation are still legible, and a hoist is located in the gable end. The single-story rear addition has wood clapboard siding and a metal roof.

SIGNIFICANCE/HISTORY

Approx. Date 1860-1889

Range of

Construction:

Specific Date of

Construction (if

known):

Architect(s)/Buil

Statement of The building at 3261 US Route 20 is located at the corner of Nelson Road **Significance:** and US Route 20 in the hamlet of Nelson Flats, a nineteenth-century postal hamlet which developed along the Cherry Valley Turnpike (US Route 20). The primary volume and wing appear to have been constructed between 1859 and 1875, serving as a store and post office until about 1928. As shown in a 1909 photograph, the store had a single storefront similar in appearance to the present reconstructed storefront. After about 1928, the building was purchased by Francis Costello and converted to an inn and restaurant. During this time, the original storefront on the south elevation was significantly altered with the addition of brick veneer and a metal awning. In the early twentieth century, the building was restored with the reconstruction of eight-over-eight window sash and a storefront approximating the appearance of the historic storefront. The rear addition was constructed in the late twentieth or early twenty-first century when the building was converted to serve as a retail store and food processing incubator by SUNY Morrisville. Due to the extensive alterations of the primary volume in the mid-twentieth century, the building at 3261 US Route



Report Created: January 03, 2024

Statement of 20 does not appear to retain sufficient integrity of materials or workmanship

Significance: to meet National Register eligibility criteria.

Bibliography: Beers, D.G. 1875. Atlas of Madison County, New York. Pomeroy, Whitman

& Co., Philadelphia, PA. Available at:

https://historicmapworks.com/Atlas/US/7121/Madison+County+1875/New%2

French, J.H. 1859. Gillette's Map of Madison Co., New York. J.E. Gillette,

Publisher, Philadelphia, PA.

Nelson Farms. 2023. "History." Available at: https://nelsonfarms.org/history/.

Accessed December 2023.

Photograph. 1909. "W.W. Richards's Store, Nelson, N.Y." Available at: https://sites.rootsweb.com/~nymadiso/bit-of-past/borg/nelson02.jpg

(Accessed December 2023).

(Accessed December 2023).

Photograph. 1976. "Nelson Inn." Available at: https://nyheritage.contentdm.oclc.org/digital/collection/srr_enhs/id/123/

SURVEYOR RECOMMENDATION

Proposed Not Eligible

Eligibility:

Proposed

Historic District:

SURVEY INFORMATION

Survey Project Historic Resources Survey, Hoffman Falls Wind Project, Towns of Fenner,

Name: Nelson, Smithfield, and Eaton, Madison County, New York

Survey Project 23SR00571

Number:



Report Created: January 03, 2024



South and east elevations



West and south elevations



1909 Photograph



1976 Photograph



Report Created: January 03, 2024

4151 US Route 20, Nelson

USN:

Property Name:

Historic Property

Name:

Address: 4151 US Route 20

Municipality: Nelson

County: Madison

Zip: 13408

Parcel ID:

Lat/Long: 42.9125, -75.7200



DESCRIPTION

Current Use: Domestic, Agriculture/Subsistence

Historic Use: Domestic, Agriculture/Subsistence

Materials: <Foundation> - Stone <Walls> - Wood <Roof> - Metal

Architectural EarlyClassicalRevival

Classification:

Outbuildings / Barn

Landscape Features:

Alterations: Rear addition, porch added/altered

Physical The residence at 4151 US Route 20 is an early nineteenth-century building **Description:** with Early Classical Revival influences. The building consists of a central,

three-bay-wide, one-and-a-half story block with a front facing gable flanked by side-gabled, two-bay-wide, one-and-a-half story wings with lower roofs. The building has an undecorated frieze and is set on a relatively prominent



Report Created: January 03, 2024

Physical stone foundation. The basement is lit by windows and is accessible through **Description:** an east entry. The fenestration on the primary (south) elevation consists of

six-over-six wood sash in the wings, a tripartite window in the gable, and vinyl replacement windows in the central block. The south-facing windows are topped with simple molded lintels. Pilasters mark the corners of the porch, which has been altered with non-historic posts and railings. There is a shed roofed rear addition on the east wing. The property includes two nineteenth- or early-twentieth-century agricultural buildings, a low barn with front addition and a shed with sliding doors.

SIGNIFICANCE/HISTORY

Approx. Date 1750-1819

Range of

Construction:

Specific Date of Construction (if

known):

Architect(s)/Buil

Statement of The residence at 4151 US Route 20 is a modest example of Early Classical Significance: Revival architecture, a style that is relatively rare in New York State and the northeast. The style is characterized by a symmetrical facade of three, five, or seven bays; a central entry portico or porch along with a central gable; a prominent foundation; and a plain frieze at the roof line. The residence at 4151 US Route 20 retains these character defining features, aside from the loss of some original porch materials. The residence has sufficient integrity of design, materials, workmanship, and setting to convey its eligibility to the National Register of Historic Places under Criterion C in the area of Architecture as a rare example of Early Classical Revival-style domestic architecture in New York State.

Bibliography: McAlester, V.S. 2018. A Field Guide to American Houses. New York, Alfred A. Knopf.

SURVEYOR RECOMMENDATION



Report Created: January 03, 2024

Proposed Eligible

Eligibility:

Proposed

Historic District:

SURVEY INFORMATION

Survey Project Historic Resources Survey, Hoffman Falls Wind Project, Towns of Fenner,

Name: Nelson, Smithfield, and Eaton, Madison County, New York

Survey Project 23SR00571

Number:



Report Created: January 03, 2024



View northwest.

South elevation.



View northeast.



Report Created: January 03, 2024

6235 US Route 20, Eaton

USN:

Property Name: Pinewoods Union Church

Historic Property Pinewoods Union Church

Name:

Address: 6235 US Route 20

Municipality: Eaton

County: Madison

Zip: 13310

Parcel ID:

Lat/Long: 42.8875, -75.5794



DESCRIPTION

Current Use: Vacant/Not In Use

Historic Use: Domestic, Agriculture/Subsistence

Materials: <Foundation> - Stone <Walls> - Wood <Roof> - Metal

Architectural other

Classification:

Outbuildings /

Landscape

Features:

Alterations:

Physical The Pinewoods Union Church is a c. 1900 vernacular church with Gothic

Description: Revival elements measuring three bays wide and four bays deep and resting

on a stacked stone foundation. The building is covered in clapboard and is capped by a front gable roof covered in standing seam metal. The roof is pierced by an interior brick chimney at the slope. The southwest (front)



Report Created: January 03, 2024

Physical elevation includes a bell tower and decorative truss in the gable. **Description:** Fenestration consists of lancet-arched stained-glass windows with

pedimented wood surrounds.

SIGNIFICANCE/HISTORY

Approx. Date 1890-1919

Range of

Construction:

Specific Date of

Construction (if

known):

Architect(s)/Buil

Statement of The Pinewoods Union Church retains sufficient integrity of location, setting,

Significance: design, materials, feeling and association to convey its significance under

Criterion A for its association with Community Planning/Development in the

community of Pine Woods and greater Madison County.

Bibliography:

SURVEYOR RECOMMENDATION

Proposed Eligible

Eligibility:

Proposed

Historic District:

SURVEY INFORMATION

Survey Project Historic Resources Survey, Hoffman Falls Wind Project, Towns of Fenner,

Name: Nelson, Smithfield, and Eaton, Madison County, New York

Survey Project 23SR00571

Number:



Report Created: January 03, 2024



Pinewoods Union Church, looking north



Pinewoods Union Church, looking southeast



Report Created: January 03, 2024

5345 Valley Mills Road, Munnsville

USN:

Property Name: Hop Kiln Ruin

Historic Property Name:

Address: 5345 Valley Mills Road

Municipality: Munnsville

County: Madison

Zip: 13409

Parcel ID:

Lat/Long: 42.9810, -75.5867



DESCRIPTION

Current Use: Vacant/Not_In_Use

Historic Use: Domestic, Agriculture/Subsistence

Materials: <Foundation> - Stone <Walls> - Stone <Roof> - No Data

Architectural Classification:

Outbuildings / other

Landscape Features:

Alterations: upper portion of building is missing

Physical The former hop kiln at 5345 Valley Mills Road is a square, stone structure

Description: lacking a roof. It has a small window in its east elevation and the wood

double door on the north elevation retains its original hinges and has a long stone lintel. Partial window openings are suggested at the top of the remnant structure on the north and south elevations. The kiln is situated very close to



Report Created: January 03, 2024

Physical the road on a property with a non-historic residence.

Description:

SIGNIFICANCE/HISTORY

Approx. Date 1820-1859

Range of

Construction:

Specific Date of Construction (if known):

Architect(s)/Buil

Statement of Hop kilns were once common throughout Madison County and Central New

Significance: York, but are now very rare. Despite its state as a ruin, the former hop kiln at 5345 Valley Mills Road has sufficient integrity of location, materials, feeling, and association to convey its eligibility to the National Register of Historic Places under Criterion A in the area of Agriculture, for its significance to the nineteenth-century hops industry in Madison County. Hops was a significant crop in the region and Madison County was the second-largest producer of

hops in the state.

Bibliography:

SURVEYOR RECOMMENDATION

Proposed Eligible

Eligibility:

Proposed

Historic District:

SURVEY INFORMATION

Survey Project Historic Resources Survey, Hoffman Falls Wind Project, Towns of Fenner,

Name: Nelson, Smithfield, and Eaton, Madison County, New York

Survey Project 23SR00571



Report Created: January 03, 2024

Number: 23SR00571



Report Created: January 03, 2024



North and east elevations



South and east elevations



Non-historic residence on property



East elevation



Report Created: January 03, 2024

3717 Welsh Church Road, Nelson

USN:

Property Name: Nelson Welsh Congregational Church

Historic Property Welsh Congregational Church

Name:

Address: 3717 Welsh Church Road

Municipality: Nelson

County: Madison

Zip: 13061

Parcel ID:

Lat/Long: 42.9020, -75.7545



DESCRIPTION

Current Use: Religion, Funerary

Historic Use: Religion, Funerary

Materials: <Foundation> - Stone <Walls> - Wood <Roof> - Asphalt

Architectural Classification:

Outbuildings / other

Landscape Features:

Alterations:

Physical The Nelson Welsh Congregational Church is three bays wide by four bays **Description:** long and rests on a random coursed, quarry faced fieldstone foundation with

dressed quoins. The church name and date (1876) are recorded on a southeast cornerstone and the mason's name, James Jones, and date are carved on a rear quoin. The front of the church is situated at grade, with



Report Created: January 03, 2024

Physical access afforded by concrete steps with an iron railing leading from a **Description:** concrete retaining wall. The front-gabled church exhibits the traditional form, massing, scale and plan of American church architecture. The primary elevation (facing east) has a central projecting entry pavilion that rises to a three-stage tower composed of a square base with skirt roof, a square belfry with pyramidal roof and an octagonal spire. The main entrance is framed by flat pilasters and surmounted with a shallow pedimented canopy supported by single molded brackets with incised scrollwork. Entry is made through paired two-panel doors with elongated upper panels. The doors are surmounted by a semi-circular fanlight of decorative glass. Above the entry is an oculus with a semi-circular surround featuring a keystone and terminating in acorn drops. The building is sheathed in novelty siding, except for the tower, which features flush board cladding. The wide eaves of the gable and the skirt roofs of the belfry are embellished with paired brackets. The fenestration includes regularly spaced, round-arched window openings framed by wooden surrounds consisting of molded keystones, impost blocks and sills. Similar openings on each face of the belfry contain blind louvers. The one-over-one wood sash windows have colored and clear leaded glass. The church property includes an associated cemetery that wraps around the west and north sides of the church. The earliest stone dates to 1809. A shed-roofed privy is located southwest of the church.

SIGNIFICANCE/HISTORY

Approx. Date 1860-1889

Range of Construction:

Specific Date of 1876

Construction (if

known):

Architect(s)/Buil James T. Jones (mason); Orrin Perry (builder)

Statement of The church was built in 1876 for the Welsh community that had begun **Significance:** arriving in Nelson in the 1840s. Families originally held religious services in their homes until the Welsh Congregational Society was formed in 1850.



Report Created: January 03, 2024

Statement of The Society purchased the old Free Baptist Society Meeting House in 1853. **Significance:** In 1876, the meeting house was moved southward in its lot to be used for a

In 1876, the meeting house was moved southward in its lot to be used for a caretaker's residence, and the Nelson Welsh Congregational Church was built in its footprint. The meeting house structure burned in 1946. The architect of the Welsh Congregational Church is not known though it is likely the Rev. Griffith Jones who planned the church and was involved in the erection of other Welsh churches in New York and Vermont. The mason was a Welsh immigrant named James T. Jones, who is known to have built a stone bridge, a hop kiln, and contributed to the masonry of several buildings at Colgate University. Jones carved his name and date in a rear quoin of the church foundation. The church with its associated cemetery and privy is listed under Criterion A for Ethnic History and Exploration/Settlement, as an important part of Welsh history in Nelson, and Criterion C, as an excellent example of ecclesiastical architecture.

Bibliography: Lozner, Christine B. 1993. National Register of Historic Places Registration Form, Nelson Welsh Congregational Church.

SURVEYOR RECOMMENDATION

Proposed Listed

Eligibility:

Proposed

Historic District:

SURVEY INFORMATION

Survey Project Historic Resources Survey, Hoffman Falls Wind Project, Towns of Fenner,

Name: Nelson, Smithfield, and Eaton, Madison County, New York

Survey Project 23SR00571

Number:




Report Created: January 03, 2024



South and east elevation



East and north elevation



Welsh Church Cemetery facing west



Welsh Church Cemetery facing north



Report Created: January 03, 2024

17 West Main Street, Morrisville

USN: 05348.000003

Property Name: The Copper Turret

Historic Property Name:

Address: 17 West Main Street

Municipality: Morrisville

County: Madison

Zip: 13408

Parcel ID:

Lat/Long: 42.8987, -75.6470



DESCRIPTION

Current Use: Commerce/Trade

Historic Use: Domestic, Agriculture/Subsistence

Materials: <Foundation> - Stone <Walls> - Wood <Roof> - Asphalt

Architectural Federal

Classification:

Outbuildings /

Landscape

Features:

Alterations:

Physical The Copper Turret is a former Federal-style residence converted to

Description: restaurant use in the late twentieth century. It consists of a circa-1814

gable-front, Federal-style building with an Italianate-style bracketed entry portico, and an ell or addition to the east featuring a second-story turret. Subsequent late-twentieth- and early-twenty-first-century additions are



Report Created: January 03, 2024

Physical cumulatively several times larger than the original residential volume. The **Description:** exterior is clad in wood clapboard and windows throughout are generally vinyl sash.

SIGNIFICANCE/HISTORY

Approx. Date 1820-1859

Range of

Construction:

Specific Date of

Construction (if

known):

Architect(s)/Buil

Statement of The Copper Turret was begun circa 1814 as a residence and reportedly

Significance: served as an inn during the late nineteenth and/or early twentieth centuries.

It was converted to a restaurant, known as Keegan's Town House

Restaurant during the late twentieth century. Due to the extensive alterations which have occurred since the mid-twentieth century, the resource does not appear to retain sufficient integrity of design, materials, or feeling to meet

National Register eligibility criteria.

Bibliography: Keegan, E.P. 1982. Building-Structure Inventory Form for Keegan's Town

House Restaurant. New York State Office of Parks, Recreation and Historic Preservation. Available at: https://cris.parks.ny.gov (Accessed December

2023).

SURVEYOR RECOMMENDATION

Proposed Not Eligible

Eligibility:

Proposed

Historic District:

SURVEY INFORMATION



Report Created: January 03, 2024

Survey Project Historic Resources Survey, Hoffman Falls Wind Project, Towns of Fenner,

Name: Nelson, Smithfield, and Eaton, Madison County, New York

Survey Project 23SR00571

Number:



Report Created: January 03, 2024



North and west elevations



East and north elevations



North elevation



West and south elevations



Report Created: January 03, 2024



East elevation



Report Created: January 03, 2024

73 West Main Street, Morrisville

USN:

Property Name: Nineteenth-century vernacular

residence (USN 05348.000020)

Historic Property

Name:

Address: 73 West Main Street

Municipality: Morrisville

County: Madison

Zip: 13408

Parcel ID:

Lat/Long: 42.8991, -75.6515



DESCRIPTION

Current Use: Domestic

Historic Use: Domestic

Materials: <Foundation> - Stone <Walls> - Synthetics <Roof> - Asphalt

Architectural GreekRevival

Classification:

Outbuildings /

Landscape

Features:

Alterations:

Physical The residence at 73 West Main Street is a one-and-one-half-story Greek

Description: Revival-derived gable-and-ell house with vinyl siding and vinyl windows. A

single-story entry porch features simple turned posts and balusters.

SIGNIFICANCE/HISTORY



Report Created: January 03, 2024

Approx. Date 1820-1859

Range of

Construction:

Specific Date of

Construction (if

known):

Architect(s)/Buil

Statement of The residence at 73 West Main Street was constructed prior to 1850 and is

Significance: typical of modest residences of the nineteenth century in its scale and

gable-and-ell form. Due to an apparent lack of historic significance as well as loss of integrity of materials resulting from the use of vinyl siding and windows, the resource does not appear to meet National Register eligibility

criteria.

Bibliography: Evans, G. 1853. Topographical Map of Madison County, New York. Anthony

D. Byles, Publisher, Philadelphia, PA. Available at:

https://www.loc.gov/resource/g3803m.la000516/ (Accessed December

2023).

SURVEYOR RECOMMENDATION

Proposed Not Eligible

Eligibility:

Proposed

Historic District:

SURVEY INFORMATION

Survey Project Historic Resources Survey, Hoffman Falls Wind Project, Towns of Fenner,

Name: Nelson, Smithfield, and Eaton, Madison County, New York

Survey Project 23SR00571

Number:



Report Created: January 03, 2024



North elevation



Report Created: January 03, 2024

5284 West Road, Eaton

USN:

Property Name: West Farm

Historic Property

Name:

Address: 5284 West Road

Municipality: Eaton

County: Madison

Zip: 13408

Parcel ID:

Lat/Long: 42.8879, -75.6503



DESCRIPTION

Current Use:

Historic Use:

Materials: <Foundation> - Stone <Walls> - Synthetics <Roof> - Asphalt

Architectural GreekRevival

Classification:

Outbuildings / Barn

Landscape Features:

Alterations:

Physical The West Farm is a farmstead of approximately 4.8 acres comprised of an **Description**: altered Greek Revival-style residence, a nineteenth-century barn complex,

and a small shed. The residence is one and one half stories in height with a side gable roof and a symmetrical primary elevation. The building has a wide wood fascia and cornice returns. A group of gable-roofed additions extends



Report Created: January 03, 2024

Physical to the north. Windows and doors throughout are non-historic. The barn **Description:** complex includes a large gambrel-roof dairy barn with a smaller attached gable-roofed barn, all with metal roofing and board-and-batten siding. A small period shed has wood sash and board-and-batten siding.

SIGNIFICANCE/HISTORY

Approx. Date 1820-1859

Range of

Construction:

Specific Date of

Construction (if

known):

Architect(s)/Buil

Statement of The West Farm was established by Charles West in about 1846 and

Significance: eventually consisted of 240 acres. Like many Central New York farms, it specialized in dairy in the late nineteenth and early twentieth centuries, as evidenced by the large gambrel-roofed barn. Although the setting of the farmstead is intact, with several surviving farm buildings, the residence has been significantly altered on the exterior with the addition of modern siding, windows, and doors. As a result, the residence does not retain sufficient integrity of materials and workmanship for the farmstead to meet National Register eligibility criteria.

Bibliography: Smith, J.H. 1880. History of Chenango and Madison Counties, New York,

Volume II. D. Mason & Co. Syracuse, NY.

SURVEYOR RECOMMENDATION

Proposed Not Eligible

Eligibility:

Proposed

Historic District:

SURVEY INFORMATION



Report Created: January 03, 2024

Survey Project Historic Resources Survey, Hoffman Falls Wind Project, Towns of Fenner,

Name: Nelson, Smithfield, and Eaton, Madison County, New York

Survey Project 23SR00571

Number:



Report Created: January 03, 2024



Shed, view south



West and north elevations



Barn complex, view southwest



West and north elevations



Report Created: January 03, 2024

NE Side West Wilcox Road, Eaton

USN:

Property Name: Old West Eaton Cemetery

Historic Property Name:

Address: NE Side West Wilcox Road

Municipality: Eaton

County: Madison

Zip: 13334

Parcel ID:

Lat/Long: 42.8535, -75.6733



DESCRIPTION

Current Use: Funerary

Historic Use: Funerary

Materials: <Foundation> - No Data <Walls> - No Data <Roof> - No Data

Architectural Classification:

Outbuildings / Landscape Features:

Alterations:

Physical Old West Eaton Cemetery is an approximately 0.4-acre cemetery containing

Description: an estimated 28 burials dating from 1821 to 1855. The cemetery is

overgrown with vegetation and is set back from West Wilcox Road approximately 300 feet. Therefore, it is minimally visible from the public

right-of-way.



Report Created: January 03, 2024

SIGNIFICANCE/HISTORY

Approx. Date 1820-1859

Range of Construction:

Specific Date of ca. 1821

Construction (if known):

Architect(s)/Buil

Statement of Old West Eaton Cemetery was established in about 1821 as a burying

Significance: ground serving area families. It likely fell out of use when the larger West

Eaton Village Cemetery became established nearby. Old West Eaton Cemetery appears to meet National Register Criterion A in the area of Exploration/Settlement for its association with the early settlement of the

Town of Eaton.

Bibliography: Find A Grave. 2023. Old West Eaton Cemetery. Added August 23, 2009.

Available at:

https://www.findagrave.com/cemetery/2319852/old-west-eaton-cemetery

(Accessed December 2023).

SURVEYOR RECOMMENDATION

Proposed Eligible

Eligibility:

Proposed

Historic District:

SURVEY INFORMATION

Survey Project Historic Resources Survey, Hoffman Falls Wind Project, Towns of Fenner,

Name: Nelson, Smithfield, and Eaton, Madison County, New York

Survey Project 23SR00571

Number:



Report Created: January 03, 2024





View north View north



Report Created: January 03, 2024

3449 Wyss Road, Fenner

USN:

Property Name: Farmstead with Italianate-style

Residence

Historic Property

Name:

Address: 3449 Wyss Road

Municipality: Fenner

County: Madison

Zip: 13035

Parcel ID:

Lat/Long: 42.9410, -75.7666



DESCRIPTION

Current Use: Domestic, Agriculture/Subsistence

Historic Use: Domestic, Agriculture/Subsistence

Materials: <Foundation> - Stone <Walls> - Wood <Roof> - No Data

Architectural Italianate

Classification:

Outbuildings / Barn,other

Landscape

Features:

Alterations:

Physical The property at 3449 Wyss Road is a farmstead situated on a slight rise with

Description: several historic and non-historic barns and outbuildings and an Italianate

residence. The house is symmetrical, with a projecting, two bay center section flanked by single-bay wings. It has a flat roof with wide, bracketed



Report Created: January 03, 2024

Physical eaves, and a shallow gable adorning the cornice of the central section.

Description: There are entries in either wing, each with a single-story porch embellished with decorative trim and brackets. The house is sided with wood clapboards and has wood sash, two-over-two windows. The shouldered window frames are topped with pediments. The agricultural buildings include a large dairy barn complex with a gambrel roof, perpendicular rear wings, board-and-batten siding, and three concrete silos. Smaller barns and

outbuildings are found behind the residence and main barn.

SIGNIFICANCE/HISTORY

Approx. Date 1860-1889

Range of

Construction:

Specific Date of

Construction (if

known):

Architect(s)/Buil

Statement of The property at 3449 Wyss Road has sufficient integrity of location, setting,

Significance: design, materials, feeling, and association to convey its eligibility to the National Register of Historic Places under Criterion C in the area of Architecture, as a good example of a nineteenth-century farmstead with an Italianate-style residence. The farmstead retains a number of historic farm buildings and meets Criterion A in the area of Agriculture for its association with dairy farming in Madison County.

Bibliography:

SURVEYOR RECOMMENDATION

Proposed Eligible

Eligibility:

Proposed

Historic District:



Report Created: January 03, 2024

SURVEY INFORMATION

Survey Project Historic Resources Survey, Hoffman Falls Wind Project, Towns of Fenner,

Name: Nelson, Smithfield, and Eaton, Madison County, New York

Survey Project 23SR00571

Number:



Report Created: January 03, 2024



Outbuildings

View west.







Main barn



Report Created: January 03, 2024

3480 Wyss Road, Fenner

USN:

Property Name:

Historic Property Wyss Road School House

Name:

Address: 3480 Wyss Road

Municipality: Fenner

County: Madison

Zip: 13035

Parcel ID:

Lat/Long: 42.9415, -75.7645



DESCRIPTION

Current Use: Domestic

Historic Use: Domestic, Agriculture/Subsistence

Materials: <Foundation> - Stone <Walls> - Wood <Roof> - Metal

Architectural Classification:

Outbuildings / Landscape Features:

Alterations: Addition to north side

Physical The former schoolhouse at 3480 Wyss Road is a characteristic single-story **Description:** building oriented parallel to the road. It has wood clapboard siding and three

bays of wood sash two-over-two windows on the west (street-facing) elevation and two bays of windows flanking an external chimney on the south elevation. The entry on the north elevation has been altered by



Report Created: January 03, 2024

Physical additions and it has a metal roof.

Description:

SIGNIFICANCE/HISTORY

Approx. Date 1820-1859

Range of

Construction:

Specific Date of Construction (if

known):

Architect(s)/Buil

Statement of Despite its conversion for domestic use, the building at 3480 Wyss Road

Significance: retains its wood siding and windows, and its integrity of feeling, location,

setting, and association as a rural, one-room schoolhouse. It has sufficient integrity to convey its eligibility to the National Register of Historic Places under Criterion A in the area of Education for its association with rural

education in Madison County.

Bibliography:

SURVEYOR RECOMMENDATION

Proposed Eligible

Eligibility:

Proposed

Historic District:

SURVEY INFORMATION

Survey Project Historic Resources Survey, Hoffman Falls Wind Project, Towns of Fenner,

Name: Nelson, Smithfield, and Eaton, Madison County, New York

Survey Project 23SR00571

Number:



Report Created: January 03, 2024



Detail of west elevation

View south



View east



Report Created: January 03, 2024

East of 3348 Wyss Road, Fenner

USN:

Property Name: Lyons Cemetery (also Wyss

Cemetery)

Historic Property Lyons Cemetery; Wyss Cemetery

Name:

Address: East of 3348 Wyss Road

Municipality: Fenner

County: Madison

Zip: 13035

Parcel ID:

Lat/Long: 42.9374, -75.7716



DESCRIPTION

Current Use: Funerary

Historic Use: Domestic, Agriculture/Subsistence

Materials: <Foundation> - No Data <Walls> - No Data <Roof> - No Data

Architectural Classification:

Outbuildings / Statuary_Sculpture_or_Monument

Landscape Features:

Alterations:

Physical Lyons Cemetery is a rurally situated burial ground of less than one acre with

Description: an estimated 157 markers. The stones are arranged in

northwest-to-southeast rows oriented perpendicular to Wyss Road, an

unusual configuration for the cemeteries in the Town of Fenner. The earliest



Report Created: January 03, 2024

Physical stone is dated 1827. Artistic motifs include patriotic themes, books, urns,

Description: and architectural details. While most markers date from the nineteenth century, a few date to the twentieth and twenty-first centuries and are

representative of later funerary aesthetics. Unmarked graves are likely to be

present.

SIGNIFICANCE/HISTORY

Approx. Date 1820-1859

Range of

Construction:

Specific Date of 1833

Construction (if

known):

Architect(s)/Buil

Statement of Lyons Cemetery is eligible under Criterion A in the area of

Significance: Exploration/Settlement and Community Planning/Development for its

association with the development of the Town of Fenner. It is also eligible under Criterion C for Art, as its assemblage of funerary art that reflects the

evolving aesthetics of the community over this extended period.

Bibliography: Weiskotten, Daniel H. 1999. Cemeteries of Fenner, Madison County, NY.

https://sites.rootsweb.com/~nyccazen/Cemeteries/Fenner/ (accessed

December 28, 2023).

SURVEYOR RECOMMENDATION

Proposed Eligible

Eligibility:

Proposed

Historic District:

SURVEY INFORMATION

Survey Project Historic Resources Survey, Hoffman Falls Wind Project, Towns of Fenner,



Report Created: January 03, 2024

Name: Nelson, Smithfield, and Eaton, Madison County, New York

Survey Project 23SR00571

Number:



Report Created: January 03, 2024



Miscellaneous stones



General view of cemetery



Miscellaneous stones



Report Created: January 03, 2024

2705 Eaton Road, Eaton

USN:

Property Name: Eaton Grade School

Historic Property Eaton Grade School

Name:

Address: 2705 Eaton Road

Municipality: Eaton

County: Madison

Zip: 13334

Parcel ID: 136.18-1-1

Lat/Long: 42.8536, -75.6158



DESCRIPTION

Current Use:

Historic Use: Education

Materials: <Foundation> - No Data <Walls> - Brick <Roof> - Slate

Architectural other

Classification:

Outbuildings /

Landscape

Features:

Alterations: Alterations to original door openings; addition of garage bay on northwest

(side) addition

Physical The Eaton Grade School was constructed in 1936 in the Classical Revival

Description: style with funding from the New Deal-era Public Works Administration

(PWA). The one-story former school measures 15 bays wide and one bay deep and rests on a brick foundation. The building consists on a main central block with two lateral gable roof wings on the northwest and



Report Created: January 03, 2024

Physical southeast elevations. The southeast (front) elevation includes a full-height **Description:** central projecting gable with cornice returns below the roof line and an elaborate wood panel flanked by floral swags. The panel features a globe adorned with a scroll that reads "Eaton Grade School, NY". The truncated hip roof is covered in slate shingle and is pierced by two heavy interior brick chimneys. The roof line is decorated with modillions and the corners of the building include brick quoins. Fenestration consists of double-hung, wood sash 12-over-12 round arch windows with wood sash one-over-one windows in the lateral wings. The original central entrance on the southeast elevation has been infilled and replaced with a single aluminum door while the entrance on the northwest wing has been replaced with a one-bay garage door.

SIGNIFICANCE/HISTORY

Approx. Date 1920-1944

Range of Construction:

Specific Date of 1936

Construction (if

known):

Architect(s)/Buil

Statement of The Eaton Grade School retains sufficient integrity of location, design,

Significance: setting, materials, workmanship, feeling, and association to convey its

significance under Criterion A for its association with Education in the early twentieth century in Madison County and as an example of a PWA-funded

school building constructed during the Great Depression.

Bibliography: Living New Deal. 2024. "Eaton Grade School (Former) - Eaton NY."

Available at: https://livingnewdeal.org/sites/old-grade-school-eaton-ny/

(Accessed January 2024).

SURVEYOR RECOMMENDATION

Proposed Eligible



Report Created: January 03, 2024

Eligibility: Eligible

Proposed Historic District:

SURVEY INFORMATION

Survey Project Historic Resources Survey, Hoffman Falls Wind Project, Towns of Fenner,

Name: Nelson, Smithfield, and Eaton, Madison County, New York

Survey Project 23SR00571

Number:



Report Created: January 03, 2024



Eaton Grade School, looking southwest



Eaton Grade School, looking northwest



Eaton Grade School, signage, looking southwest



Report Created: January 03, 2024

2949 Eaton Road, Eaton

USN:

Property Name: Moseley-Kellogg House

Historic Property Moseley-Kellogg House

Name:

Address: 2949 Eaton Road

Municipality: Eaton

County: Madison

Zip: 13334

Parcel ID: 136.-1-3.1

Lat/Long: 42.8655, -75.6195



DESCRIPTION

Current Use: Domestic

Historic Use: Domestic

Materials: <Foundation> - Stone <Walls> - Brick <Roof> - Asphalt

Architectural Georgian

Classification:

Outbuildings / Barn, Garage or Carriage House

Landscape Features:

Alterations: A historic-era three-bay wood frame garage is attached to the southwest

(side) elevation.

Physical The Moseley-Kellogg House is a two-story ca. 1810 Federal-style residence

Description: measuring five bays wide and five bays deep. The brick dwelling rests on a

stacked stone foundation and is capped by a side gable roof covered in asphalt shingle. The roof profile includes stepped parapet end walls with



Report Created: January 03, 2024

Physical paired double end chimneys. Fenestration consists of vinyl sash 12-over-12 **Description:** windows decorated with flat arch lintels and simple sills. The southeast

(front) and northeast (side) elevations includes deeply recessed central doors adorned with a round arch (front elevation), paneled doors, and semicircular fanlights.

SIGNIFICANCE/HISTORY

Approx. Date 1750-1819

Range of

Construction:

Specific Date of

Construction (if

known):

Architect(s)/Buil

Statement of According to available historic atlases, the home was owned by A. Moseley Significance: in 1859 and W. Kellogg in 1875. However, scant information was recovered

to suggest either individual or their descendants were of significant importance on the local or state level. The dwelling stands as an excellent and rare example of Federal-style architecture in Madison County and is therefore eligible for listing in the S/NRHP under Criterion C in the area of Architecture.

Bibliography: Beers, D.G. 1875. Atlas of Madison County, New York. Pomeroy, Whitman, and Company Publishers, Philadelphia, Pennsylvania.

Gillette, John E. 1859. Gillette's Map of Madison County, New York. John E.

Gillette Publisher, Philadelphia, Pennsylvania.

French, J.H. 1859. Gillette's Map of Madison Co. New York. Jno. E. Gillette, Philadelphia, PA. Library of Congress, Geography and Maps Division. Available at: https://www.loc.gov/item/2015585024/ (Accessed October 2023).

SURVEYOR RECOMMENDATION



Report Created: January 03, 2024

Proposed Eligible

Eligibility:

Proposed

Historic District:

SURVEY INFORMATION

Survey Project Historic Resources Survey, Hoffman Falls Wind Project, Towns of Fenner,

Name: Nelson, Smithfield, and Eaton, Madison County, New York

Survey Project 23SR00571

Number:



Report Created: January 03, 2024



Moseley-Kellogg House, facing northwest



Moseley-Kellogg House, facing southwest



Moseley-Kellogg House, overview, facing northwest



Report Created: January 03, 2024

2304 Fenner Road, Cazenovia

USN:

Property Name: Evergreen Cemetery

Historic Property Evergreen Cemetery

Name:

Address: 2304 Fenner Road

Municipality: Cazenovia

County: Madison

Zip: 13035

Parcel ID:

Lat/Long: 42.9322, -75.8406



DESCRIPTION

Current Use: Funerary

Historic Use: Funerary

Materials: <Foundation> - No Data <Walls> - No Data <Roof> - No Data

Architectural Classification:

Outbuildings / Walls or Fences, Statuary Sculpture or Monument

Landscape Features:

Alterations:

Physical Evergreen Cemetery is an approximately 27-acre Rural cemetery with an **Description**: more than 7,000 burials located just east of the Village of Cazenovia. The

landscaping is generally unplanned with no formal pathways, fencing, or outbuildings. Gravestones are generally arranged in north-south rows (with some variation due to the hilly topography) and a network of curving drives



Report Created: January 03, 2024

Physical provides access through the site. Plantings include several mature trees but **Description:** few smaller shrubs. The headstones are modestly ornate and typical of the

time period and the cemetery includes one stone vault banked into a small slope. A small wood-frame maintenance building is located near the

entrance on Fenner Road.

SIGNIFICANCE/HISTORY

Approx. Date 1750-1819

Range of

Construction:

Specific Date of 1814

Construction (if

known):

Architect(s)/Buil

Statement of Evergreen Cemetery was established in 1814 as a community burying **Significance**: ground for the settlement of Cazenovia and eventually grew to become a

Rural cemetery encompassing nearly 27 acres. Gravestones predating 1814 (the earliest is 1799) were likely relocated to Evergreen Cemetery. Evergreen Cemetery appears to meet Criterion A in the area of Community Planning/Development and Settlement/Exploration for its association with the early developmental history of Cazenovia. The cemetery is also significant under Criterion C in the area Art as it contains a collection of identifiable headstone designs and motifs that are characteristic for the time period (1799-1819). Among the burials in the cemetery are actor Roy Atwell, U.S. Congressman Justin Dwinelle, and U.S. Treasury Secretary Charles Fairchild.

Bibliography: Find A Grave. 2023. "Evergreen Cemetery." Added January 1, 2000.

Available at:

https://www.findagrave.com/cemetery/64466/evergreen-cemetery (Accessed January 2024)

January 2024).

Weiskotten, D. 1999. "Early Cazenovia Village Cemeteries, Madison County, NY." Available at:



Report Created: January 03, 2024

Bibliography: https://sites.rootsweb.com/~nyccazen/Cemeteries/Cazenovia/VillageCems.h

SURVEYOR RECOMMENDATION

Proposed Eligible

Eligibility:

Proposed

Historic District:

SURVEY INFORMATION

Survey Project Historic Resources Survey, Hoffman Falls Wind Project, Towns of Fenner,

Name: Nelson, Smithfield, and Eaton, Madison County, New York

Survey Project 23SR00571

Number:



Report Created: January 03, 2024



Evergreen Cemetery, looking northeast



Evergreen Cemetery, looking northwest




Evergreen Cemetery, mausoleum, looking northeast



Evergreen Cemetery, representative view



Report Created: January 03, 2024



Evergreen Cemetery, representative view of nineteenth-century gravestones



Report Created: January 03, 2024

8 Fenner Street, Cazenovia

USN:

Property Name: Fountainview

Historic Property Name:

Address: 8 Fenner Street

Municipality: Cazenovia

County: Madison

Zip: 13035

Parcel ID: 95.45-1-62

Lat/Long: 42.9293, -75.8477



DESCRIPTION

Current Use: Domestic

Historic Use: Domestic

Materials: <Foundation> - Stone <Walls> - Asphalt <Roof> - No Data

Architectural Italianate

Classification:

Outbuildings / Landscape Features:

Alterations: Replacement windows and roof material

Physical Fountainview is a two-story Italianate-style dwelling measuring three bays **Description:** wide and four bays deep. The house rests on a cut stone foundation and is

covered in clapboard. The low-pitched hipped roof is covered in asphalt shingle and pierced by an interior brick chimney. The roofline includes paired brackets, incised bands, and decorative friezes. The west (front)



Report Created: January 03, 2024

Physical elevation includes two full-height projecting gables with cornice returns. A

Description: partial-width one-story porch is attached to the west elevation and is

decorated with a spindlework frieze below the roofline, brackets, and square columns. Fenestration consists of replacement two-over-two aluminum sash windows decorated with pedimented window hoods. The south (side) elevation features a full-height projecting bay window. A bay window is also

located on the north (side) elevation.

SIGNIFICANCE/HISTORY

Approx. Date 1860-1889

Range of

Construction:

Specific Date of c. 1880

Construction (if

known):

Architect(s)/Buil

Statement of Fountainview was constructed after 1875 and is an excellent example of

Significance: Italianate-style domestic architecture in Madison County. The residence

retains sufficient integrity of location, setting, materials, design,

workmanship, and feeling to meet National Register Criterion C in the area

of Architecture.

Bibliography: Beers, D.G. 1875. Atlas of Madison County, New York. Pomeroy, Whitman

& Co., Philadelphia, PA. Available at:

https://historicmapworks.com/Atlas/US/7121/Madison+County+1875/New%2

SURVEYOR RECOMMENDATION

Proposed Eligible

Eligibility:

Proposed

Historic District:

SURVEY INFORMATION



Report Created: January 03, 2024

Survey Project Historic Resources Survey, Hoffman Falls Wind Project, Towns of Fenner,

Name: Nelson, Smithfield, and Eaton, Madison County, New York

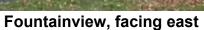
Survey Project 23SR00571

Number:



Report Created: January 03, 2024







Fountainview, facing north



Report Created: January 03, 2024

Opposite 4556 Linklaen Road, Cazenovia

USN:

Property Name: St. Agnes Cemetery / St. James

Cemetery

Historic Property

Name:

Address: Opposite 4556 Linklaen Road


Municipality: Cazenovia

County: Madison

Zip: 13035

Parcel ID:

Lat/Long: 42.9448, -75.8457



DESCRIPTION

Current Use: Funerary

Historic Use: Funerary

Materials: <Foundation> - No Data <Walls> - No Data <Roof> - No Data

Architectural Classification:

Outbuildings / Walls_or_Fences,other

Landscape Features:

Alterations:

Physical St. Agnes Cemetery / St. James Cemetery is an approximately 8.4-acre

Description: cemetery with an estimated 1,800 grave markers and more than 2,000

known burials. Grave markers include typical funerary motifs of the nineteenth and early twentieth centuries and are arranged in north-south



Report Created: January 03, 2024

Physical rows around branching, curved drives. A low stone retaining wall is located **Description:** along the east side, between the cemetery and Lincklaen Road. At the northeast corner of the site is a concrete vault.

SIGNIFICANCE/HISTORY

Approx. Date 1860-1889

Range of

Construction:

Specific Date of 1860

Construction (if

known):

Architect(s)/Buil

Statement of St. Agnes Cemetery / St. James Cemetery was founded in 1860 by the **Significance:** Roman Catholic St. James Parish, which had been established in 1847 in

the Village of Cazenovia. Individuals interred in the cemetery are reported to include many Irish who fled the potato famine from 1845 to 1852. The cemetery was expanded in 1911 through purchase of additional land and is still in active use. The cemetery appears to meet National Register Criterion A in the area of Community Planning and Development for its association with the Irish immigrant community in Cazenovia during the nineteenth century.

Bibliography: Find A Grave. 2023. "St. James Cemetery." Added December 30, 2000. Available at:

https://www.findagrave.com/cemetery/262147/saint-james-cemetery (Accessed December 2023).

St. James Roman Catholic Church. 2023. "Our History." Available at: https://stjamescaz.org/our-history/ (Accessed December 2023).

Weiskotten, D.H. 2000. "Catholic Cemetery, Town of Cazenovia, Madison County, NY." Available at:

https://sites.rootsweb.com/~nyccazen/Cemeteries/Cazenovia/CatholicCem.h



Report Created: January 03, 2024

SURVEYOR RECOMMENDATION

Proposed Eligible

Eligibility:

Proposed

Historic District:

SURVEY INFORMATION

Survey Project Historic Resources Survey, Hoffman Falls Wind Project, Towns of Fenner,

Name: Nelson, Smithfield, and Eaton, Madison County, New York

Survey Project 23SR00571

Number:




Report Created: January 03, 2024





View west

View northeast



View east



Report Created: January 03, 2024

4035 Nelson Road, Nelson

USN:

Property Name: Nelson Grange No. 1271

Historic Property Nelson Grange No. 1271

Name:

Address: 4035 Nelson Road

Municipality: Nelson

County: Madison

Zip: 13035

Parcel ID: 96.19-1-13

Lat/Long: 42.9180, -75.7770



DESCRIPTION

Current Use:

Historic Use: Social, Recreation and Culture

Materials: <Foundation> - Stone <Walls> - Wood <Roof> - Asphalt

Architectural NoStyle

Classification:

Outbuildings /

Landscape

Features:

Alterations: Shed roof addition on east elevation of ell.

Physical The Nelson Grange No. 1271 is a one-story gable front building measuring

Description: three bays wide and six bays deep. The building rests on a cut stone

foundation and is covered in clapboard siding. The front gable roof is covered in asphalt shingle and pierced by an exterior brick chimney. A one-story projecting gable is located on the north (side) elevation while



Report Created: January 03, 2024

Physical another stepped projecting gable is attached to the east (front) elevation. **Description:** Fenestration consists of wood sash two-over-two windows with simple

hoods and sills.

SIGNIFICANCE/HISTORY

Approx. Date 1890-1919

Range of Construction:

Specific Date of c. 1912

Construction (if

known):

Architect(s)/Buil

Statement of The Nelson Grange No. 1271 was constructed c. 1912 as a meeting hall for

Significance: the local chapter of the National Grange of the Order of Patrons of

Husbandry (commonly the Grange), a national organization which advocated for the economic well-being of farmers. The building retains sufficient integrity of location, design, setting, materials, workmanship, feeling, and association to convey its significance under Criterion A in the area of Agriculture for its association with the Granger movement in Madison

County in the early twentieth century.

Bibliography:

SURVEYOR RECOMMENDATION

Proposed Eligible

Eligibility:

Proposed

Historic District:

SURVEY INFORMATION

Survey Project Historic Resources Survey, Hoffman Falls Wind Project, Towns of Fenner,

Name: Nelson, Smithfield, and Eaton, Madison County, New York



Report Created: January 03, 2024

Survey Project 23SR00571 Number:



Report Created: January 03, 2024



Nelson Grange No. 1271, looking southwest



Nelson Grange No. 1271, looking northwest



Report Created: January 03, 2024

5456-5748 Oxbow Road, Smithfield

USN:

Property Name: New York Holstein Historic Site -

Highland Stock Farm

Historic Property Highland Stock Farm

Name:

Address: 5456-5748 Oxbow Road

Municipality: Smithfield

County: Madison

Zip: 13035

Parcel ID:

Lat/Long: 42.9729, -75.6960



DESCRIPTION

Current Use: Domestic

Historic Use: Domestic, Agriculture/Subsistence

Materials: <Foundation> - No Data <Walls> - No Data <Roof> - No Data

Architectural Classification:

Outbuildings / Statuary_Sculpture_or_Monument,other

Landscape Features:

Alterations:

Physical The New York Holstein Historic Site - Highland Stock Farm is a circa-1870

Description: former dairy farm consisting of a Greek Revival-derived gable-and-ell

residence at 5456 Oxbow Road, an early-twentieth-century concrete silo at 5748 Oxbow Road, and a 1928 bronze memorial plaque affixed to a granite



Report Created: January 03, 2024

Physical boulder. A machine shed and manufactured residence at 5748 Oxbow Road **Description:** are non-historic.

SIGNIFICANCE/HISTORY

Approx. Date 1945-1969

Range of Construction:

Specific Date of Farm ca. 1870; monument 1928

Construction (if

known):

Architect(s)/Buil

Statement of The New York Holstein Historic Site was the nineteenth-century dairy farm Significance: known as Highland Stock Farm, established in about 1870 by Gerrit Smith Miller (1845-1937). Miller was the grandson of noted abolitionist and progressive activist Gerrit Smith, and the farm is located roughly one-half mile northwest of the Smith estate in the hamlet of Peterboro. Miller was raised in Peterboro and attended preparatory school in Boston, followed by Harvard University. In 1869, he traveled through northern Europe visiting dairy farms and purchased three cows and one bull in West Friesland in the Netherlands. With these four animals, Miller founded the first registered Holstein-Friesian herd in the United States, which he called the Kriemhild Herd. Desirable for their adaptability, efficiency, and outstanding production volume, Holsteins quickly became one of the most popular breeds in the U.S. and, according to the Holstein Association USA, cows of Holstein

descent make up over 90% of the cows on U.S. dairy farms today.

In the late nineteenth century, dairying became the primary agricultural activity in Madison County and much of New York State. Miller was active in promoting the Holstein-Friesian breed and served as editor of the Holstein Breeders' Association of America's Holstein Herd Book. Miller resided in the family home in Peterboro; therefore, the two residences shown on the Beers 1875 Atlas of Madison County on the site of the dairy farm under Miller's ownership were likely tenant farmhouses. One of those two residences, the



Report Created: January 03, 2024

Statement of Greek Revival-derived gable-and-ell house at 5456 Oxbow Road, is extant, **Significance:** along with a concrete silo at 5748 Oxbow Road. The Kriemhild Herd was dispersed following Miller's death in 1937.

In 1929, the New York State Holstein-Friesian Association held a field day in Miller's honor and dedicated the bronze plaque (dated 1928) standing on the approximately 0.05-acre parcel which Miller donated to the association. The event reportedly drew a crowd of over 4,000.

Despite the presumed loss of several agricultural buildings, the New York Holstein Historic Site - Highland Stock Farm appears to meet National Register Criterion A in the area of Agriculture for its association with the development of Holstein-Friesian breeding in New York State and the U.S.

Bibliography: Beers, D.G. 1875. Atlas of Madison County, New York. Pomeroy, Whitman & Co., Philadelphia, PA. Available at: https://historicmapworks.com/Atlas/US/7121/Madison+County+1875/New%2

Holstein Association USA. 2023. "Holstein 101." Available at: https://www.holsteinusa.com/holstein_breed/holstein101.html (Accessed December 2023).

Holstein Breeders' Association of America. 1885. Holstein Herd-Book., Volumes I - V. Egbert, Fidlar, & Chambers, Printers and Binders, Davenport, IA.

Murray, J. 2023. "Gerrit Smith Miller: A Pioneer in Baseball, Football and Farming." National Baseball Hall of Fame. Available at: https://baseballhall.org/discover/baseball-history/gerrit-smith-miller-a-pioneer

Sernett. 2022. "'Cradle of the Breed': Gerrit Smith Miller & His Kriemhild Holsteins." New York Almanack. Available at: https://www.newyorkalmanack.com/2022/03/cradle-of-the-breed-gerrit-smith

SURVEYOR RECOMMENDATION



Report Created: January 03, 2024

Proposed Eligible

Eligibility:

Proposed

Historic District:

SURVEY INFORMATION

Survey Project Historic Resources Survey, Hoffman Falls Wind Project, Towns of Fenner,

Name: Nelson, Smithfield, and Eaton, Madison County, New York

Survey Project 23SR00571

Number:



Report Created: January 03, 2024

IMAGES







View north



View north



View east



Report Created: January 03, 2024



Monument detail



Report Created: January 03, 2024

4664 Park Street, Smithfield

USN: 05313.000020

Property Name: Greek Revival-Italianate-style

Residence

Historic Property

Name:

Address: 4664 Park Street

Municipality: Smithfield

County: Madison

Zip: 13134

Parcel ID:

Lat/Long: 42.9667, -75.6873



DESCRIPTION

Current Use: Domestic

Historic Use: Domestic

Materials: <Foundation> - Stone <Walls> - Synthetics <Roof> - Metal

Architectural Italianate, Greek Revival

Classification:

Outbuildings / Garage or Carriage House

Landscape Features:

Alterations:

Physical The residence at 4664 Park Street is a two-story Greek Revival-style

Description: residence in a gable-and-ell configuration with a two-story Italianate-style

volume added to the west. The residence is located on Park Street in the

hamlet of Peterboro, facing the village green. Windows on the two



Report Created: January 03, 2024

Physical street-facing elevations have pedimented wood headers and there is a **Description:** semi-hexagonal bay at the first floor of the west elevation. The primary entry is set within a full-width porch and secondary porches retain some historic fabric in the form of a Greek Revival entablature on the north and Italianate-style posts on the north and west. The exterior has been altered with the addition of vinyl siding and vinyl windows, and the loss of some historic porch posts. A New York State historic marker to the west of the house notes that Peterboro resident Elizabeth Smith Miller introduced the bloomer costume during the nineteenth-century dress reform movement.

SIGNIFICANCE/HISTORY

Approx. Date 1820-1859

Range of

Construction:

Specific Date of Construction (if

known):

Architect(s)/Buil

Statement of The residence at 4664 Park Street was constructed circa 1840-1850 and **Significance:** later expanded to the west. The presence of the historic marker suggests it was associated with Elizabeth Smith Miller (1822-1911), daughter of Gerrit Smith, the noted abolitionist and progressive activist whose home stood directly across the village green from 4664 Park Street. Elizabeth Smith Miller was a lifelong activist and is best known as the first person to wear the Turkish style pantaloons that later became known as "bloomers."

> The residence appears to meet National Register Criterion C in the area of Architecture as a contributing resource to the Peterboro Historic District as an example of a Greek Revival-style residence with later Italianate-style additions. The residence may also meet National Register Criterion A as a contributing resource to the Peterboro Historic District for its association with the development of the hamlet in the early and mid-nineteenth century as a center for progressive thought and activism in Central New York.



Report Created: January 03, 2024

Statement of Individually, the residence may also meet National Register Criterion B for **Significance:** its association with Elizabeth Smith Miller and the dress reform movement.

Bibliography: National Park Service. 2015. "Elizabeth Smith Miller." Available at:

https://www.nps.gov/wori/learn/historyculture/elizabeth-smith-miller.htm

(Accessed December 2023).

SURVEYOR RECOMMENDATION

Proposed Eligible

Eligibility:

Proposed Peterboro Historic District

Historic District:

SURVEY INFORMATION

Survey Project Historic Resources Survey, Hoffman Falls Wind Project, Towns of Fenner,

Name: Nelson, Smithfield, and Eaton, Madison County, New York

Survey Project 23SR00571

Number:



Report Created: January 03, 2024



South elevation



East and north elevations



West elevation



North and west elevations



Report Created: January 03, 2024

Rathbun Road, Cazenovia

USN:

Property Name: T-bar lift

Historic Property

Name:

Address: Rathbun Road

Municipality: Cazenovia

County: Madison

Zip: 13035

Parcel ID:

Lat/Long: 42.9769, -75.8527



DESCRIPTION

Current Use: RecreationandCulture

Historic Use: RecreationandCulture

Materials: <Foundation> - No Data <Walls> - Wood <Roof> - Metal

Architectural

Classification:

Outbuildings /

Landscape

Features:

Alterations:

Physical The T-bar lift is a surface ski lift comprised of a 1,700-foot-long cable carried

Description: on steel towers between a drive station at the bottom of the lift and a tension

station at top of the lift. The tension and drive stations are housed in

three-sided structures which have metal-clad gable roofs and

board-and-batten siding. T-shaped steel bars hang from the cable to carry



Report Created: January 03, 2024

Physical skiers up the hill.

Description:

SIGNIFICANCE/HISTORY

Approx. Date 1945-1969

Range of Construction:

Specific Date of 1961

Construction (if

known):

Architect(s)/Buil

Statement of The T-bar lift was constructed in 1961 and retains a high degree of integrity

Significance: to the Cazenovia Ski Club's proposed period of significance of ca.

1933-1975. As a critical piece of infrastructure carrying skiers up the hill, the T-bar contributes to the club's significance under National Register Criterion A in the area of Entertainment/Recreation as a notable surviving small

private ski club in New York State.

Bibliography: Liftblog. 2023. "T-Bar - Cazenovia Ski Club, NY." Available at:

https://liftblog.com/t-bar-cazenovia-ski-club-ny/ (Accessed December 2023).

SURVEYOR RECOMMENDATION

Proposed Eligible

Eligibility:

Proposed Cazenovia Ski Club

Historic District:

SURVEY INFORMATION

Survey Project Historic Resources Survey, Hoffman Falls Wind Project, Towns of Fenner,

Name: Nelson, Smithfield, and Eaton, Madison County, New York

Survey Project 23SR00571

Number:



Report Created: January 03, 2024



View southwest towards drive station (smaller structure)



View west towards lift towers and cable in background



Report Created: January 03, 2024

5251 Rathbun Road, Cazenovia

USN:

Property Name: Cazenovia Ski Club Single-story

Building

Historic Property

Name:

Address: 5251 Rathbun Road

Municipality: Cazenovia

County: Madison

Zip: 13035

Parcel ID:

Lat/Long: 42.9771, -75.8528

DESCRIPTION

Current Use: RecreationandCulture

Historic Use: Recreation and Culture

Materials: <Foundation> - No Data <Walls> - Wood <Roof> - Metal

Architectural

Classification:

Outbuildings /

Landscape

Features:

Alterations:

Physical The single-story building southwest of the Ski Patrol Building has gable and

Description: shed roofs, board-and-batten siding, and wood windows.

SIGNIFICANCE/HISTORY

Disclaimer: The Trekker data on this form has not yet been reviewed or approved by NYS OPRHP staff.

39 of 68

NO IMAGE

AVAILABLE



Report Created: January 03, 2024

Approx. Date 1945-1969

Range of

Construction:

Specific Date of

Construction (if

known):

Architect(s)/Buil

Statement of The single-story building was constructed between 1955 and 1972. The

Significance: building retains a high degree of integrity to the Cazenovia Ski Club's

proposed period of significance of ca. 1933-1975 and contributes to the club's significance under National Register Criterion A in the area of Entertainment/Recreation as a notable surviving small private ski club in

New York State.

Bibliography: Vintage Aerials. 2023. Aerial Imagery of Madison County, NY. Available at:

https://www.historicaerials.com/viewer (Accessed December 2023).

SURVEYOR RECOMMENDATION

Proposed Eligible

Eligibility:

Proposed Cazenovia Ski Club

Historic District:

SURVEY INFORMATION

Survey Project Historic Resources Survey, Hoffman Falls Wind Project, Towns of Fenner,

Name: Nelson, Smithfield, and Eaton, Madison County, New York

Survey Project 23SR00571

Number:

IMAGES

No photos



Report Created: January 03, 2024

5251 Rathbun Road, Cazenovia

USN:

Property Name: Ski Patrol Building

Historic Property Name:

Address: 5251 Rathbun Road

Municipality: Cazenovia

County: Madison

Zip: 13035

Parcel ID:

Lat/Long: 42.9772, -75.8526



DESCRIPTION

Current Use: RecreationandCulture

Historic Use: Recreation and Culture

Materials: <Foundation> - Concrete <Walls> - Wood <Roof> - Metal

Architectural

Classification:

Outbuildings /

Landscape Features:

Alterations:

Physical The Ski Patrol Building is a single-story gable-roofed building with

Description: board-and-batten siding and a mix of wood and vinyl windows. A portion of

the west elevation has a shed roof with clerestory windows.

SIGNIFICANCE/HISTORY



Report Created: January 03, 2024

Approx. Date 1945-1969

Range of

Construction:

Specific Date of

Construction (if

known):

Architect(s)/Buil

Statement of The Ski Patrol Building appears to have been constructed prior to 1955. The

Significance: building retains a high degree of integrity to the Cazenovia Ski Club's

proposed period of significance of ca. 1933-1975 and contributes to the club's significance under National Register Criterion A in the area of Entertainment/Recreation as a notable surviving small private ski club in

New York State.

Bibliography: Vintage Aerials. 2023. Aerial Imagery of Madison County, NY. Available at:

https://www.historicaerials.com/viewer (Accessed December 2023).

SURVEYOR RECOMMENDATION

Proposed Eligible

Eligibility:

Proposed Cazenovia Ski Club

Historic District:

SURVEY INFORMATION

Survey Project Historic Resources Survey, Hoffman Falls Wind Project, Towns of Fenner,

Name: Nelson, Smithfield, and Eaton, Madison County, New York

Survey Project 23SR00571

Number:



Report Created: January 03, 2024



View southwest



Report Created: January 03, 2024

5251 Rathbun Road, Cazenovia

USN:

Property Name: Cazenovia Ski Club A-Frame Lodge

Historic Property Name:

Address: 5251 Rathbun Road

Municipality: Cazenovia

County: Madison

Zip: 13035

Parcel ID:

Lat/Long: 42.9774, -75.8528



DESCRIPTION

Current Use: RecreationandCulture

Historic Use: Recreation and Culture

Materials: <Foundation> - Concrete <Walls> - Wood <Roof> - Metal

Architectural Classification:

Outbuildings /
Landscape
Features:

Alterations:

Physical The A-Frame Lodge is a wood modestly scaled A-frame building with

Description: board-and-batten siding, a metal roof, and wood stove heat. The west gable

elevation is completely glazed to allow expansive views of the ski slope to the west. An unenclosed wood deck is located to the south of the building.

SIGNIFICANCE/HISTORY



Report Created: January 03, 2024

Approx. Date 1945-1969

Range of

Construction:

Specific Date of

Construction (if

known):

Architect(s)/Buil

Statement of The A-Frame Lodge was constructed between 1955 and 1972 for use by

Significance: members of the Cazenovia Ski Club. It's A-frame form is strongly associated

with winter recreation and skiing, and the building recalls the A-frame vacation cabins which reached the zenith of their popularity during the mid-twentieth century. The building retains a high degree of integrity to the Cazenovia Ski Club's proposed period of significance of ca. 1933-1975 and contributes to the club's significance under National Register Criterion A in the area of Entertainment/Recreation as a notable surviving small private ski

club in New York State.

Bibliography: Vintage Aerials. 2023. Aerial Imagery of Madison County, NY. Available at:

https://www.historicaerials.com/viewer (Accessed December 2023).

SURVEYOR RECOMMENDATION

Proposed Eligible

Eligibility:

Proposed Cazenovia Ski Club

Historic District:

SURVEY INFORMATION

Survey Project Historic Resources Survey, Hoffman Falls Wind Project, Towns of Fenner,

Name: Nelson, Smithfield, and Eaton, Madison County, New York

Survey Project 23SR00571

Number:



Report Created: January 03, 2024



View west



Report Created: January 03, 2024

5525 Rathburn Road, Cazenovia

USN:

Property Name: Nichols House

Historic Property Nichols House

Name:

Address: 5525 Rathburn Road

Municipality: Cazenovia

County: Madison

Zip: 13035

Parcel ID: 67.-2-74

Lat/Long: 42.9911, -75.8529



DESCRIPTION

Current Use: Domestic

Historic Use: Domestic, Agriculture/Subsistence

Materials: <Foundation> - Stone <Walls> - Wood <Roof> - Asphalt

Architectural GreekRevival

Classification:

Outbuildings / Garage or Carriage House

Landscape Features:

Alterations: Full width rear addition and partial width side addition.

Physical The Nichols House is a two-story ca. 1840 Greek Revival dwelling

Description: measuring four bays wide and three bays deep. The house is capped by a

hipped roof covered in asphalt shingle and rests on a cut stone foundation. The roofline includes a cornice and frieze decorated with a modillion band with dentil bands above and below. The house is covered in clapboard with



Report Created: January 03, 2024

Physical pilaster corner boards. Fenestration consists of replacement vinyl sash **Description:** windows with simulated six-over-six panes. The east (front) elevation

includes an offset entrance with side lights and a transom supported by decorative columns. A shed roof porch dating to the late nineteenth or early twentieth century is attached to the east elevation and rests on concrete piers. The porch is supported by decorative columns with spindlework brackets. A one-and-a-half story addition with an integral porch is attached to the west (rear) elevation while a one-story partial width hipped roof addition is attached to the north (side) elevation.

A c. 1985 two-bay garage and a larger c. 2000 garage are located to the southwest of the dwelling. A small historic-era brick oven capped by a hipped roof is located immediately to the east of the garages.

SIGNIFICANCE/HISTORY

Approx. Date 1820-1859

Range of

Construction:

Specific Date of c. 1840

Construction (if

known):

Architect(s)/Buil

Statement of The house is attributed to A. Nichols on an 1859 atlas and a later 1875 atlas

Significance: of Madison County. However, no information was recovered to suggest A.

Nichols or his descendants were significant on the local, state, or national level. The house retains sufficient integrity of location, design, setting, materials, workmanship, feeling, and association to convey its significance under Criterion C as an intact and representative example of Greek Revival domestic architecture in Madison County.

Bibliography: Beers, D.G. 1875. Atlas of Madison County, New York. Pomeroy, Whitman, and Company Publishers, Philadelphia, Pennsylvania.

Gillette, John E. 1859. Gillette's Map of Madison County, New York. John E.

Gillette Publisher, Philadelphia, Pennsylvania.



Report Created: January 03, 2024

Bibliography:

French, J.H. 1859. Gillette's Map of Madison Co. New York. Jno. E. Gillette, Philadelphia, PA. Library of Congress, Geography and Maps Division. Available at: https://www.loc.gov/item/2015585024/ (Accessed October 2023).

SURVEYOR RECOMMENDATION

Proposed Eligible

Eligibility:

Proposed

Historic District:

SURVEY INFORMATION

Survey Project Historic Resources Survey, Hoffman Falls Wind Project, Towns of Fenner,

Name: Nelson, Smithfield, and Eaton, Madison County, New York

Survey Project 23SR00571

Number:



Report Created: January 03, 2024



Nichols House, looking northwest



Nichols House, looking southwest



Nichols House, outbuildings, looking west



Report Created: January 03, 2024

4448 Ridge Road, Cazenovia

USN: 05302.000024

Property Name: York Lodge (Bittersweet)

Historic Property York Lodge / Bittersweet

Name:

Address: 4448 Ridge Road

Municipality: Cazenovia

County: Madison

Zip: 13035

Parcel ID:

Lat/Long: 42.9393, -75.8579



DESCRIPTION

Current Use: Domestic

Historic Use: Domestic

Materials: <Foundation> - No Data <Walls> - Wood <Roof> - Asphalt

Architectural TudorRevival

Classification:

Outbuildings / Garage_or_Carriage_House,Walls_or_Fences,other

Landscape Features:

Alterations:

Physical York Lodge is an early-twentieth-century summer estate consisting of a

Description: Jacobethan Revival residence, carriage house, gardener's cottage, and

several additional smaller outbuildings and landscape features, including a stone wall along Ridge Road. The main house is not visible from the public

right-of-way.



Report Created: January 03, 2024

SIGNIFICANCE/HISTORY

Approx. Date 1890-1919

Range of Construction:

Specific Date of 1911

Construction (if

known):

Architect(s)/Buil George Bisham Page (Architect), Timothy Heffernan

Statement of York Lodge, originally known as Bittersweet, was built for a wealthy

Significance: Philadelphia family in the early twentieth century. The estate is listed in the S/NRHP under National Register Criterion A for its association with the development of an upscale lakeside summer community in and near the Village of Cazenovia in the nineteenth and early twentieth centuries. It is also listed in the S/NRHP under Criterion C as an outstanding example of a large summer residence of the early twentieth century. The estate has been subdivided and no longer extends to the lake shore. The S/NRHP nomination completed in 1990 notes that the proposed boundary included only those parcels which included the main house and contributing buildings; it should be noted that the boundary as shown in the Cultural Resources Information System does not include all of the contributing buildings.

Bibliography: LaFrank, K. 1990. Bittersweet. National Register of Historic Places

Registration Form. Available at: https://cris.parks.ny.gov (Accessed

December 2023).

SURVEYOR RECOMMENDATION

Proposed Listed

Eligibility:

Proposed

Historic District:

SURVEY INFORMATION

Survey Project Historic Resources Survey, Hoffman Falls Wind Project, Towns of Fenner,



Report Created: January 03, 2024

Name: Nelson, Smithfield, and Eaton, Madison County, New York

Survey Project 23SR00571

Number:



Report Created: January 03, 2024



Carriage house and gardener's cottage, view northwest



Carriage house, view west



Report Created: January 03, 2024

2785 Smith Road, Eaton

USN:

Property Name: Smith House

Historic Property Smith House

Name:

Address: 2785 Smith Road

Municipality: Eaton

County: Madison

Zip: 13346

Parcel ID: 153.-1-2

Lat/Long: 42.8528, -75.5762



DESCRIPTION

Current Use: Domestic

Historic Use: Domestic, Agriculture/Subsistence

Materials: <Foundation> - Stone <Walls> - Wood <Roof> - Asphalt

Architectural Italianate

Classification:

Outbuildings / Barn

Landscape Features:

Alterations:

Physical The Smith House is a two-story, ca. 1855 Italianate-style dwelling measuring

Description: three bays wide and two bays deep. The house rests on a cut stone

foundation and is caped by a low-pitched hipped roof with a central square cupola. Both the roofline of the dwelling and the cupola are decorated with

paired brackets and an unadorned frieze. Fenestration consists of



Report Created: January 03, 2024

Physical double-hung four-over-four wood sash windows decorated with flattened **Description:** arch hoods and simple surrounds. The northeast (front) elevation includes a one-story, full-width porch supported by decorative columns and dentils below the roofline. A one-and-a-half-story historic-era wing is attached to the southeast (rear) elevation. The addition includes a projecting bay widow on the southeast (side) elevation. A large, nineteenth-century barn is located to the southwest (rear) of the dwelling. It has a gable-front volume with vertical board siding and an ell with clapboard siding and a shed roof and false front giving the appearance of a flat roof. The barn has six-over-six wood windows and a round-arched window in the gable end, as well as a wide frieze at the eaves.

SIGNIFICANCE/HISTORY

Approx. Date 1820-1859

Range of Construction:

Specific Date of c. 1855

Construction (if

known):

Architect(s)/Buil

Statement of Based on historic mapping, the Smith House appears to have been Significance: constructed between 1853 and 1859. According to an 1875 atlas of Madison

County, the home was owned by Solomon Smith. However, scant information was recovered to suggest that Smith was a significant figure on the local or state level. However, the property is an excellent example of an Italianate-style farmhouse and period barn in Madison County and retains sufficient integrity of setting, location, design, materials, workmanship, feeling, and association to convey its significance under Criterion C in the area of Architecture.

Bibliography: Beers, D.G. 1875. Atlas of Madison County, New York. Pomeroy, Whitman and Company Publisher, Philadelphia, Pennsylvania.

Evans, G. 1853. Topographical Map of Madison County, New York. Anthony



Report Created: January 03, 2024

Bibliography: D. Byles, Publisher, Philadelphia, PA. Available at:

https://www.loc.gov/resource/g3803m.la000516/ (Accessed December

2023).

French, J.H. 1859. Gillette's Map of Madison Co. New York. Jno. E. Gillette, Philadelphia, PA. Library of Congress, Geography and Maps Division. Available at: https://www.loc.gov/item/2015585024/ (Accessed October 2023).

SURVEYOR RECOMMENDATION

Proposed Eligible

Eligibility:

Proposed

Historic District:

SURVEY INFORMATION

Survey Project Historic Resources Survey, Hoffman Falls Wind Project, Towns of Fenner,

Name: Nelson, Smithfield, and Eaton, Madison County, New York

Survey Project 23SR00571

Number:



Report Created: January 03, 2024

IMAGES



Smith House, barn, facing west



Smith House, facing southwest



Smith House, facing west



Report Created: January 03, 2024

3667 Thomas Road, Nelson

USN:

Property Name: Case House

Historic Property Case House

Name:

Address: 3667 Thomas Road

Municipality: Nelson

County: Madison

Zip: 13035

Parcel ID: 107.-2-49.1

Lat/Long: 42.9000, -75.8091



DESCRIPTION

Current Use: Domestic

Historic Use: Domestic, Agriculture/Subsistence

Materials: <Foundation> - Stone <Walls> - Synthetics <Roof> - Asphalt

Architectural GreekRevival

Classification:

Outbuildings / Barn

Landscape Features:

Alterations: Historic-era, one-story rear ell

Physical The Case House is a one-and-a-half-story ca. 1835 Greek Revival

Description: farmhouse measuring three bays wide and two bays deep. A one-story

historic-era rear ell projects from the northwest (rear) elevation. The house rests on a stone foundation and is covered in replacement vinyl siding. The side gable roof is covered in asphalt shingle and is pierced by a centrally



Report Created: January 03, 2024

Physical placed interior brick chimney at the ridgeline and an exterior brick chimney in **Description**: the gable end. Fenestration consists of vinyl sash nine-over-nine windows

with frieze band windows below the roofline on the southeast (front) elevation. The southeast elevation also includes a central entry with sidelights covered by a partial-width porch with a simple unadorned entablature and supported by heavy square posts. A nineteenth-century English barn is located to the northwest (rear) of the dwelling. It has a gable roof, wood windows, and board-and-batten siding.

SIGNIFICANCE/HISTORY

Approx. Date 1820-1859

Range of

Construction:

Specific Date of

Construction (if

known):

Architect(s)/Buil

Statement of A review of historic-era atlases reveals the house was associated with

Significance: Alexus (Alexis) Case in 1859 and 1875. However, scant information was

recovered relating to Alexus Case or members of his family to indicate they were significant on the local and state level. The farmhouse stands as an intact example of modest Greek Revival domestic architecture in Madison County and is therefore eligible for listing in the S/NRHP under Criterion C in

the area of Architecture.

Bibliography: Beers, D.G. 1875. Atlas of Madison County, New York. Pomeroy, Whitman,

and Company Publishers, Philadelphia, Pennsylvania.

Gillette, John E. 1859. Gillette's Map of Madison County, New York. John E.

Gillette Publisher, Philadelphia, PA.

French, J.H. 1859. Gillette's Map of Madison Co. New York. Jno. E. Gillette, Philadelphia, PA. Library of Congress, Geography and Maps Division. Available at: https://www.loc.gov/item/2015585024/ (Accessed October 2023).



Report Created: January 03, 2024

SURVEYOR RECOMMENDATION

Proposed Eligible

Eligibility:

Proposed

Historic District:

SURVEY INFORMATION

Survey Project Historic Resources Survey, Hoffman Falls Wind Project, Towns of Fenner,

Name: Nelson, Smithfield, and Eaton, Madison County, New York

Survey Project 23SR00571

Number:



Report Created: January 03, 2024

IMAGES



Case House, facing northwest



Case House, facing northwest



Case House, facing southwest



Report Created: January 03, 2024

9 Union Street, Cazenovia

USN: 05344.000368

Property Name: New York State Police Academy /

Cazenovia College: Stephen M. Schneeweiss Athletic Complex

Historic Property Stephen M. Schneeweiss Athletic

Name: Complex

Address: 9 Union Street


Municipality: Cazenovia

County: Madison

Zip: 13035

Parcel ID:

Lat/Long: 42.9350, -75.8530



DESCRIPTION

Current Use: Government

Historic Use: Domestic, Agriculture/Subsistence

Materials: <Foundation> - No Data <Walls> - Brick <Roof> - Synthetics

Architectural MidcenturyModern

Classification:

Outbuildings /

Landscape

Features:

Alterations:

Physical The former Stephen M. Schneeweiss Athletic Complex at Cazenovia

Description: College is a group of mid-twentieth-century brick buildings housing

gymnasia, a swimming pool, and other facilities along with outdoor tennis



Report Created: January 03, 2024

Physical courts and playing fields. Two of the building volumes feature barrel roofs **Description**: supported on laminated timber arches which extend past the exterior wall

plane giving the appearance of flying buttresses. The fenestration consists of ribbon windows at the clerestory level. These two building volumes are connected by a single-story volume. A larger flat-roofed volume to the north is also connected to the barrel-roofed volumes.

SIGNIFICANCE/HISTORY

Approx. Date 1945-1969

Range of Construction:

Specific Date of 1968

Construction (if

known):

Architect(s)/Buil

Statement of The former Stephen M. Schneeweiss Athletic Complex was constructed in

Significance: 1968, with the large flat-roofed volume added in the late 1980s or early 1990s. The 1968 laminated arch buildings containing a basketball court and

pool appear to be part of the mid-twentieth century development plan devised and implemented by Moore & Hutchinson. The 1980s athletic

buildings and additions also part of the complex are likely non-contributing. The complex appears to be contributing to

non-contributing. The complex appears to be contributing to the Cazenovia College Historic District, despite being discontiguous. The district has been determined to be S/NRHP-eligible by NYSHPO under National Register Criterion A in the area of Education and Criterion C in the area of

Architecture.

Bibliography: Historic Aerials. 2023. Historic aerial imagery. Available at:

https://www.historicaerials.com/viewer (Accessed December 2023).

NYSHPO. 2023. Eligibility Evaluation for USN 05344.000353. May 19, 2023.

Available at: https://cris.parks.ny.gov/ (Accessed December 2023).

SURVEYOR RECOMMENDATION



Report Created: January 03, 2024

Proposed Eligible

Eligibility:

Proposed

Historic District:

SURVEY INFORMATION

Survey Project Historic Resources Survey, Hoffman Falls Wind Project, Towns of Fenner,

Name: Nelson, Smithfield, and Eaton, Madison County, New York

Survey Project 23SR00571

Number:




Report Created: January 03, 2024

IMAGES



West elevation



West and south elevations



West elevation and later addition



Report Created: January 03, 2024

West of 5501 Rathbun Road, Cazenovia

USN:

Property Name: Rathbun Cemetery; Reynolds

Cemetery

Historic Property Reynolds Cemetery; Spencer

Name: Cemetery

Address: West of 5501 Rathbun Road

Municipality: Cazenovia

County: Madison

Zip: 13035

Parcel ID:

Lat/Long: 42.9877, -75.8578

DESCRIPTION

Current Use: Funerary

Historic Use: Domestic, Agriculture/Subsistence

Materials: <Foundation> - No Data <Walls> - No Data <Roof> - No Data

Architectural

Classification:

Outbuildings /

Landscape

Features:

Alterations:

Physical Rathburn Cemetery is a cemetery of less than one acre with an estimated

right-of-way.

Description: 12 headstones. The cemetery is located in a stand of trees and dense vegetation set back from Rathbun Road and is not visible from the public

Disclaimer: The Trekker data on this form has not yet been reviewed or approved by NYS OPRHP staff.

AVAILABLE



Report Created: January 03, 2024

SIGNIFICANCE/HISTORY

Approx. Date 1820-1859

Range of Construction:

Specific Date of c. 1821

Construction (if

known):

Architect(s)/Buil

Statement of Rathburn Cemetery could not be evaluated in terms of S/NRHP eligibilty due

Significance: to its inaccessibility and lack of visibility from the public right-of-way. The

cemetery was established c. 1812 and may meet Criterion A for its

association with Community Planning/Development and

Exploration/Settlement in the Town of Cazenovia.

Bibliography: Find A Grave. 2023. "Rathburn Cemetery." Available at:

https://www.findagrave.com/cemetery/2289596/reynolds-cemetery

(Accessed December 2023).

SURVEYOR RECOMMENDATION

Proposed Eligible

Eligibility:

Proposed

Historic District:

SURVEY INFORMATION

Survey Project Historic Resources Survey, Hoffman Falls Wind Project, Towns of Fenner,

Name: Nelson, Smithfield, and Eaton, Madison County, New York

Survey Project 23SR00571

Number:

IMAGES

No photos



Report Created: January 3, 2024

Municipality: Cazenovia # of Properties: 0

Albany Street Historic District County: Madison Acreage: 30.53

Narrative Description No notable changes to the Albany Street Historic District were

observed.

Statement of No new areas of significance were identified.

Significance

Boundary Description No changes to the existing boundary are proposed.

Boundary Justification Sources/Bibliography **Streetscapes**



Albany Street at Memorial Park, view





52-66 Albany Street, view southwest



43-57 Albany Street, view north



43-69 Albany Street, view southeast

Albany Street at Lincklaen Street, view southeast



79-87 Albany Street, view northeast

List of Properties in District

There are no Inventory Forms contained within this Proposed District.



Report Created: January 3, 2024

Municipality: Cazenovia # of Properties: 2

County: Madison Acreage: 386.67

Cazenovia Village Historic District

Narrative Description No notable changes to the Cazenovia Village Historic District were observed.

Statement of No new areas of significance were identified. **Significance**

Boundary Description No changes to the existing boundary are proposed.

Boundary Justification Sources/Bibliography Streetscapes



Albany Street at Memorial Park, view southwest



Sullivan Street at Green Street, view northeast



43 Albany Street, view northeast





Sullivan Street at Nickerson Street, view east



Albany Street at Memorial Park, view north



43-59 Albany Street, view northeast



Nickerson Street looking toward Liberty Street, view east



Northwest quadrant of intersection of Albany



View toward intersection of Albany Street and

Street and Linklaen Street, view northwest



Albany Street at Lincklaen Street, view northeast



Linklaen Street at Albany Street, view northeast

Mill Street, view southeast



52-64 Albany Street, view southwest



66-76 Albany Street, view south

List of Properties in District

Ledyard Street Contributing
Rippleton Road Contributing

Report Created: January 3, 2024

Municipality: Cazenovia # of Properties: 0

Acreage: 7.32

Cazenovia College Historic

District

Narrative Cazenovia College Historic District consists of the primary campus buildings of Description Cazenovia College on the block bounded by Nickerson, Lincklaen, Seminary, and Sullivan Streets. These include academic and dormitory buildings from the nineteenth through the mid-twentieth century. The district also includes the Midcentury Modern-style Stephen M. Schneeweiss Athletic Complex located one block north at 9 Union Street.

County: Madison

Statement of Cazenovia College has been determined by NYSHPO to meet National Register Significance Criterion A in the area of Education and National Register C in the area of Architecture. No additional areas of significance were identified in the survey.

Boundary The boundary includes all of the buildings on the block bounded by Nickerson, Description Lincklaen, Seminary, and Sullivan Streets with the exception of the Cazenovia Village Baptist Church and Parsonage and the three residences at 41, 43, and 47 Lincklaen Street. The discontiguous boundary also includes the 1968 Stephen M. Schneeweiss Athletic Complex located one block north at 9 Union Street.

Boundary The boundary includes the core campus buildings of Cazenovia College. As **Justification** stated in the NYSHPO Eligibility Evaluation for USN 05344.000353: "Over the course of the later twentieth century, Cazenovia College had also acquired a number of properties throughout the village that also supported the academic function of the institution. The vast majority of these buildings, though most are already listed on the National Register as contributing resources to the Cazenovia Village Historic District, were not designed or constructed for a directly related historical function to the college and thus are likely not contributing parts of the district. As these buildings are discontiguous to the campus itself and not historically related in function or relate only after the period of significance, these are not included within the boundary of this eligibility determination."

Sources/ NYSHPO. 2023. Eligibility Evaluation for USN 05344.000353. Available at: https:// Bibliography cris.parks.ny.gov (Accessed December 2023).

Streetscapes



Shove Hall, view southeast



Joy Hall, view northeast



Park Hall, view southeast





Farber Hall, view southeast

List of Properties in District

There are no Inventory Forms contained within this Proposed District.

Report Created: January 3, 2024

Municipality: Cazenovia # of Properties: 0

Acreage: 189.58

Chittenango Falls State Park

Building District

Narrative Chittenango Falls State Park is an approximately 195-acre park straddling the **Description** Chittenango Creek gorge and including a 167-foot waterfall, Rustic-style stone and timber picnic pavilions and a contact station; a footbridge, gorge trail, and stone stairs; a playground; restrooms; and additional support buildings. Park buildings are concentrated near the parking lot off Gorge Road, with the majority of the park consisting of forested land.

County: Madison

Statement of Chittenango Falls State Park was established through the efforts of philanthropic Significance Cazenovia residents in the late nineteenth century and was donated to the New York State Department of Education in 1922. In 2018 Chittenango Falls State Park was determined by NYSHPO to meet National Register "Criterion A in the areas of planning, conservation, and recreation and Criterion C for its landscape design and recreational architecture including the original design by landscape architect Laurie D. Cox and structures constructed by the Civilian Conservation Corps." No new areas of significance were identified in the survey and no change to the district's S/NRHP eligibility status is recommended.

Boundary The historic district boundary as shown in CRIS matches the boundary of **Description** Chittenango Falls State Park.

Justification

Boundary The boundary matches the current and historic extent of the park boundary.

Sources/ NYSHPO. 2018. Resource Evaluation for Chittenango Falls State Park. Available Bibliography at: https://cris.parks.ny.gov (Accessed December 2023).

Streetscapes



View east towards gorge



Picnic shelter, view northwest



View southeast towards gorge



Gorge trail footbridge over Chittenango Creek



View west

List of Properties in District

There are no Inventory Forms contained within this Proposed District.

Report Created: January 3, 2024

Municipality: Morrisville # of Properties: 9

> County: Madison Acreage: 41.49

Morrisville Village Historic **District**

Narrative The proposed Morrisville Village Historic District consists of residential, Description commercial, and religious/institutional buildings that form the nineteenth- and early-twentieth-century core of Morrisville surrounding a block formed by Main Street, Eaton Street, Maple Avenue, and Union Street. Buildings within the proposed district include residences of the nineteenth and early twentieth centuries in the Federal, Greek Revival, Gothic Revival, Italianate, Second Empire, and Queen Anne styles; two- and three-story commercial buildings of the nineteenth century in the Greek Revival, Italianate, and Romanesque Revival styles; the circa-1835 former Morrisville Methodist Church; and the 1936 Colonial Revival-style Morrisville-Eaton Central School (now known as the Edward R. Andrews Elementary School). Included in the proposed district are the S/NRHP-Listed First National Bank of Morrisville (90NR01448), Morrisville Public Library (04NR05252), and Morrisville Engine House (17NR00023). The district's setting is typical of a nineteenth-century village in Central New York, with a central business district organized around Main Street/US Route 20, and residential side streets. The existence of a vestigial village green on the west side of Eaton Street, essentially consisting of a wide tree lawn between the sidewalk and the street, is notable. The district contains an estimated 60 contributing buildings and fewer than 10 non-contributing buildings consisting of residences and commercial buildings of the late twentieth century.

Statement of Morrisville was founded by Thomas Morris in about 1797 and was initially known Significance as Morris Flats. With a prominent location along the Cherry Valley Turnpike (now US Route 20), the settlement grew into a small hamlet over the next two decades. In 1817, the Madison County seat was relocated to Morrisville, spurring the development of new residences, hotels, and supporting businesses. The Village of Morrisville was incorporated in 1819. Multiple branches of Callahan Brook provided water power to support the establishment of grist and saw mills, a woolen factory, a distillery, a tannery, and a foundry by the mid-nineteenth century. Although the county seat was relocated to Wampsville in 1907, the New York State School of Agriculture at Morrisville was founded in 1908, providing the basis for the village economy to the present.

> The Morrisville Village Historic District encompasses the extant residential, commercial, and religious/institutional buildings that best convey Morrisville's establishment and growth from the early nineteenth century through the early twentieth century as a center for business, manufacturing, and social/political life

in Madison County. The district appears to meet National Register Criterion A in the area of Community Planning and Development for its association with Morrisville's development from rural hamlet to county seat and college town from circa-1820 to 1936. The district also appears to meet National Register Criterion C in the area of Architecture for its collection of period residences, commercial buildings, and religious/institutional buildings representing popular styles of the early nineteenth through the early twentieth centuries.

Boundary The proposed boundary includes buildings on both sides of Eaton Street north of **Description** 80 Eaton Street; buildings on Main Street/US Route 20 between Eaton Street and the SUNY College of Agriculture and Technology at Morrisville campus; and buildings on East Maple Avenue and Union Street.

Boundary The proposed boundary includes most of Morrisville's extant nineteenth- and Justification early-twentieth-century commercial, civic, and religious/institutional buildings, with the exception of buildings on the campus of the SUNY College of Agriculture and Technology at Morrisville, for which a separate historic district is proposed. The boundary also includes the most intact and best preserved grouping of nineteenth- and early-twentieth-century housing stock in Morrisville. Buildings outside the proposed boundary generally exhibit a greater degree of alteration and loss of integrity of design and materials.

Sources/ Beers, D.G. 1875. Atlas of Madison County, New York. Pomeroy, Whitman & Co., Bibliography Philadelphia, PA. Available at: https://historicmapworks.com/Atlas/US/7121/ Madison+County+1875/New%20York/Madison%20County%201875/ (Accessed December 2023).

> Evans, G. 1853. Topographical Map of Madison County, New York. Anthony D. Byles, Publisher, Philadelphia, PA. Available at: https://www.loc.gov/resource/ g3803m.la000516/ (Accessed December 2023).

Village of Morrisville. 2023. "History." Available at: https://www.morrisvilleny.com/ community/history/ (Accessed December 2023).

Streetscapes



26 East Main Street



2 East Main Street



21 East Main Street



Morrisville Engine House



Union Street, view southeast



East Maple Avenue, view west



Former Morrisville Methodist Church



Edward R. Andrews Elementary School



Eaton Street, view north



Union Street, view southeast



Eaton Street "village green," view north



Main Street, view south



Eaton Street, view southwest



Union Street, view south

List of Properties in District

2	East Main Street	Contributing
3	East Main Street	Contributing
80	East Main Street	Contributing
93	East Main Street	Contributing
23	Eaton Street	Contributing
29	Eaton Street	Contributing
33	Eaton Street	Contributing
55	Eaton Street	Contributing
26	Main Street	Contributing

Report Created: January 3, 2024

Municipality: Morrisville # of Properties: 4

Acreage: 6.07

SUNY College of Agriculture and **Technology at Morrisville Historic**

District

Narrative The proposed SUNY College of Agriculture and Technology at Morrisville Historic Description District is comprised of the college's five campus buildings dating to its founding in 1908 and development through the mid-twentieth century These include Bicknell Hall, Madison Hall (the S/NRHP-Listed Old Madison County Courthouse [90NR01447]), Bailey Hall, Brooks Hall, and Hamilton Hall. With the exception of Brooks Hall, all of the buildings are grouped south of Main Street/U.S. Route 20 and are organized facing north to a narrow village green. The buildings are generally two to three stories in height, and with the exception of the wood-clad Madison Hall, feature brick exteriors and flat or hipped roofs.

County: Madison

Statement of The New York State School of Agriculture at Morrisville at Morrisville was one of Significance six post-secondary agricultural schools established by New York State at the turn of the twentieth century, initially offering associates degrees in agriculture and home economics. The formalization and expansion of agricultural education at the collegiate level had begun several decades earlier with the passage of the Morrill Act of 1862, which led to the establishment of public universities in many states. While New York State's land-grant university had been established in 1865 at Cornell University in Ithaca, six additional institutions were chartered by the state legislature in the first decades of the twentieth century in order to provide agricultural education throughout the state. These six schools, which were geographically located to serve all parts of the state, would eventually become part of the State University of New York (SUNY) system when it was established in 1948. In addition to the New York State School of Agriculture at Morrisville, they included the schools in Canton, Farmingdale, Alfred, Delhi, and Cobleskill. Enrollment across the SUNY system grew significantly when the first baby boomers reached college age in the 1960s. This trend is reflected in the physical expansion of the SUNY Morrisville campus during the 1960s and 1970s. During this period, Morrisville's curriculum was also expanded to include liberal arts and sciences, and the school eventually began granting bachelor's degrees in the 1990s.

> Madison Hall, the former Madison County Courthouse (1865; listed in the S/ NRHP in 1978), and Bicknell Hall, the former Madison County Clerk's Office (1898), were both constructed prior to the founding of the New York State School of Agriculture at Morrisville in 1908. When the Madison County seat was relocated in 1909, these two buildings, located prominently on a narrow village

green along Main Street, were adapted for the college's use, along with the former county jail (not extant). Bailey Hall was constructed between 1918 and 1920 on the former site of the jail. Brooks Hall, originally a dormitory, was added north of Main Street, and Hamilton Hall was completed in about 1953. All of these buildings, except for the Italianate-style wood-clad Madison Hall, are buff or yellow brick two- to three-story buildings of Classical Revival or Colonial Revival design, lending a cohesiveness to the historic core of the campus, which contrasts with the more Modernist and Brutalist-derived design of later buildings added to the south of the proposed historic district.

The proposed SUNY College of Agriculture and Technology at Morrisville Historic District appears to meet National Register Criterion A in the areas of Education and Agriculture for its association with the establishment and early development of the New York State School of Agriculture at Morrisville. The district also appears to meet National Register Criterion C in the area of Architecture for its collection of municipal and campus buildings representing popular styles of the nineteenth and twentieth centuries. Madison Hall is individually listed under Criterion A in the areas of Education and Politics/Government for its association with the early history of Madison County and for its association with the establishment of the New York State School of Agriculture at Morrisville, as well as under Criterion C in the area of Architecture as a rare example of an Italianatestyle courthouse in New York State.

Boundary The proposed boundary includes the five buildings described above, bounded by Description US Route 20 and the tax parcel of Brooks Hall to the north, South Street to the east, the main campus quadrangle to the south, and Chenango Street to the west.

Boundary The proposed boundary represents the core campus buildings of the New York **Justification** State School of Agriculture at Morrisville from its establishment in 1908 through its early development and integration into the SUNY system in the first half of the twentieth century.

Sources/ Eisenstadt, P., Ed. 2005. The Encyclopedia of New York State. Syracuse University Bibliography Press, Syracuse, NY.

> Solms, J.G.F. 1978. Old Madison County Courthouse. National Register of Historic Places Inventory - Nomination Form. Available at: https://cris.parks.ny.gov (Accessed December 2023).

Streetscapes



Brooks Hall, view north



Madison Hall, view south



View north towards Hamilton Hall, Bicknell Hall, Madison Hall, and Bailey Hall

List of Properties in District

Chenango Street Contributing

101 East Main Street Contributing

Us Route 20 Contributing

Us Route 20 Contributing



Bailey Hall, view southwest



1958 aerial photo

Report Created: January 3, 2024

Municipality: Smithfield # of Properties: 7

Peterboro Historic District County: Madison **Acreage: 111.69**

Narrative The proposed Peterboro Historic District consists of the historic core of the **Description** hamlet of Peterboro, which is organized around a village green and streets which form a loose grid. The district includes the National Historic Landmark Gerrit Smith Estate and S/NRHP-listed Peterboro Land Office, and the S/NRHP-Listed Smithfield Presbyterian Church. The proposed district also includes numerous early- and mid-nineteenth-century residences, a handful of nineteenth-century commercial buildings, and a Civil War monument located on the village green. The hamlet retains a highly intact setting, with few buildings within the proposed boundary dating from outside the proposed Period of Significance of circa 1804 to 1900. The district contains an estimated 50 contributing buildings and fewer than 10 non-contributing buildings. Contributing residences and commercial buildings are primarily wood frame buildings in the Federal, Greek Revival, and Italianate styles. Non-contributing buildings are primarily residences of the midto late twentieth century.

Statement of The hamlet of Peterboro was founded around 1804, when wealthy land trader Significance Peter Smith (namesake of the hamlet and the Town of Smithfield), established his home and land office on the north side of the village green. Smith's son Gerrit Smith (1797-1874) was a nationally prominent abolitionist, Underground Railroad station master, and philanthropist who used his family's wealth to further progressive causes and to assist those fleeing slavery. Smith attended the 1835 Utica Convention, an antislavery meeting which was suspended when the attendees were driven out of the Bleecker Street Presbyterian Church in Utica by a violent mob. Smith reconvened the meeting in Peterboro, counting on residents of the hamlet to assist in providing lodging and board to the roughly 350 delegates who attended what would become the inaugural meeting of the New York State Antislavery Society on October 22, 1835. Smith regularly hosted visitors who were active in reform movements, including Harriet Tubman, Frederick Douglass, John Brown, and Elizabeth Cady Stanton. Some formerly enslaved and free Blacks who found refuge in Peterboro chose to reside in the hamlet.

> Without direct rail service or proximity to a larger population center, Peterboro never grew into a manufacturing or transportation center, and today it retains the physical layout, setting, and feeling of a mid-nineteenth-century hamlet. Many of the buildings presumed to have sheltered attendees of the 1835 meeting of the New York State Antislavery Society are still standing. Also included within the proposed boundary is the former Free Church at 5245 Swamp Road. The church was built by Gerrit Smith in 1847 and hosted speakers including Sojourner Truth,

Harriet Tubman, William Lloyd Garrison, and Frederick Douglass. The Peterboro Historic District appears to meet National Register Criterion C in the area of Architecture as an intact nineteenth-century rural hamlet organized around a village green. It also appears to meet Criterion A in the areas of Social History and Black Ethnic Heritage for its association with the 1835 establishment of the New York State Antislavery Society, its association with nineteenth-century progressive reform activity in general, and its association with the small Black community that developed in the hamlet during the nineteenth century.

Boundary The proposed boundary includes properties along Pleasant Valley Road and Description Oxbow Road between Elizabeth Street and Old County Road; properties along the entire lengths of Elizabeth Street and Park Street; properties along Swamp Road north of Elizabeth Street; and properties along Peterboro Road/Main Street south and west of 4367 Peterboro Road.

Boundary The proposed boundary includes the tax parcels of the nineteenth-century Justification buildings which form the historic center of the hamlet of Peterboro as shown on mid-nineteenth-century mapping.

Sources/ Beers, D.G. 1875. Atlas of Madison County, New York. Pomeroy, Whitman & Co., Bibliography Philadelphia, PA. Available at: https://historicmapworks.com/Atlas/ US/7121Madison+County+1875/New%20York/Madison%20County%201875/ (Accessed December 2023).

> Potrikus, A. 2005. "Peterboro Church rang with fervor." Syracuse Post-Standard, February 10, 2005. Available at: https://www.syracuse.com/news/2005/02/ peterboro_church_rang_with_fer.html (Accessed December 2023).

Streetscapes



5313 Oxbow Road, view west



4581-4593 Peterboro Road, view northwest



View west along Park Street



4708 Park Street, view east



4694 Park Street, view south



View south, Civil War monument and village green



View east along village green



View northeast along Pleasant Valley Road



4694 and 4690 Park Street, view southeast



Smithfield Presbyterian Church, view north



View northwest along Main Street



Gerrit Smith estate, view northwest



View northwest along Main Street



5322 Oxbow Road, view northeast

List of Properties in District

5322	Oxbow Road	Contributing
BIN 3367300	Oxbow Road	Not Contributing
4690	Park Street	Contributing
4664	Park Street	Contributing
4543	Peterboro Road	Contributing
4543	Peterboro Road	Contributing
5255	Pleasant Valley Road	Contributing

Report Created: January 3, 2024

Municipality: Cazenovia # of Properties: 4

County: Madison Cazenovia Ski Club Acreage: 52.31

Narrative Cazenovia Ski Club is a roughly 100-acre private alpine ski area consisting of **Description** several cleared trails, forested glades, T-bar and rope tow surface lifts, an A-frame lodge, and several smaller support buildings. Buildings are grouped on the east side of the property, alongside Rathbun Road, with the primary ski trails running from west (upslope) to east (downslope.) The A-frame lodge has board-andbatten siding, a metal roof, and a large wood deck. Other buildings on the site generally have wood siding, wood windows, and metal roofs.

Statement of Clearing of ski trails on the site of the Cazenovia Ski Club began following the Significance 1932 Lake Placid Olympics and the club was formally established in 1941. A few small buildings were present on the site by 1955 and the A-frame lodge and T-bar lift were constructed between 1955 and 1972. The club is open only to members, who pay an annual fee. Maintenance, snowmaking, ski patrol, and lift operation are handled by members and the club is governed by an elected board of directors.

> Alpine skiing in the United States became widely popular following the 1932 Lake Placid Olympics. Many ski areas throughout the country were established in the ensuing decades, with advances in transportation, snowmaking, mechanized lifts, and ski equipment contributing to sustained growth through the 1970s. The 1980s saw the closure of many smaller ski areas as larger resorts expanded their offerings and upgraded their facilities. An estimated 350 defunct ski areas are located in New York State. Alpine ski areas in New York State have historically taken many forms: commercial areas of various sizes from large "destination" resorts to local "mom and pop" ski areas, state-owned facilities located on public lands, small areas operated by municipalities or educational institutions, and private or nonprofit membership clubs such as the Cazenovia Ski Club.

The Cazenovia Ski Club is significant as a small, private ski area established in the early twentieth century and retaining landscape features and buildings constructed during its period of significance of ca. 1933 to 1975. The Cazenovia Ski Club is believed to be the oldest among the very few remaining private ski areas in New York State, along with the 33-acre Skaneateles Ski Club (1959), the 300-acre Hunt Hollow Ski Club in the Finger Lakes (1966), and the 750-acre HoliMont in western New York (1961). The Cazenovia Ski Club retains a high degree of integrity conveying its significance under National Register Criterion A in the area of Entertainment/Recreation as a notable example of a small private ski club in New York State. Contributing features include the cleared trails, A-

frame lodge, Ski Patrol building, single-story building, and the T-bar lift. An equipment garage to the southeast of the main building group was constructed in the late 1980s or early 1990s and is therefore non-contributing.

Boundary The proposed boundary is the limits of the ski club's tax parcel. It is bordered on **Description** the east by Rathbun Road and on the north, west, and south by private land.

Boundary The entire tax parcel is "skiable" and open to club members. The tax parcel Justification appears to represent the historic extent of the Cazenovia Ski Club's property and appears to be unchanged since the conclusion of the period of significance in about 1975.

Sources/ Cazenovia Ski Club. 2010. "Cazenovia ski club offers great slopes, rich tradition." Bibliography Available at: https://skicaz.com/2010/12/cazenovia-ski-club-offers-great-slopesrich-tradition/ (Accessed December 2023).

> International Skiing History Association. 2023. "Posters Art and More." Available at: https://www.skiinghistory.org/explore/gallery (Accessed December 2023).

New England Lost Ski Areas Project. 2023. "New York." Available at: https:// www.nelsap.org/ny/ny.html (Accessed December 2023).

Ski Central. 2023. "New York Resorts." Available at: https://www.skicentral.com/ newyork.html (Accessed December 2023).

Vintage Aerials. 2023. Aerial Imagery of Madison County, NY. Available at: https:// www.historicaerials.com/viewer (Accessed December 2023).

Streetscapes



View west

List of Properties in District

5251	Rathbun Road	Contributing
5251	Rathbun Road	Contributing
	Rathbun Road	Contributing
5251	Rathbun Road	Contributing