
To:	Bradley W. Russell, Ph.D. Historic Preservation Specialist - Archaeology Division for Historic Preservation New York State Office of Parks, Recreation & Historic Preservation
From:	Joseph Kwiatek, Archaeology Project Manger Moira Magni, Project Archaeologist EDR
Date:	March 18, 2024
Reference:	Hoffman Falls Wind Project Revised Archaeological Site Avoidance Plan
NYSHPO No:	21PR03978

Introduction

On behalf of Hoffman Falls Wind LLC, a wholly owned subsidiary of Liberty Renewables Inc. (the Applicant), Environmental Design & Research, Landscape Architecture, Engineering, and Environmental Services, D.P.C. (EDR) conducted Phase IB archaeological survey for the proposed Hoffman Falls Wind Project (the Facility), located in the Towns of Eaton, Fenner, Nelson, and Smithfield, Madison County, New York. The proposed Facility is an approximately 100-megawatt wind-powered electric generating facility and will consist of up to 24 wind turbines and supporting infrastructure, which will include access roads, collection lines, an aircraft detection lighting system, a meteorological tower, temporary laydown yards, a collection substation, and an associated point-of-interconnection (POI), as well as other Facility components.

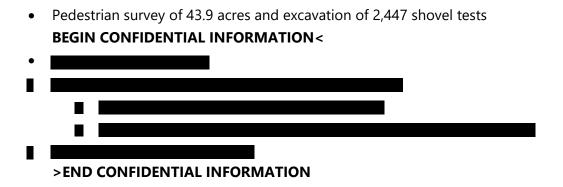
This Revised Archaeological Site Avoidance Plan (the Plan) summarizes the archaeological resources identified by the Phase IB survey that are currently located within the Area of Potential Effect (APE), and the proposed Avoidance Measures for these resources which, if not avoided could be potentially impacted by the Facility layout. In comments dated February 9, 2024, the New York State Office of Parks, Recreation & Historic Preservation (OPRHP) requested a more detailed explanation of avoidance procedures and objected to proposed grading within the 50-foot avoidance buffer around site **BEGIN CONFIDENTIAL INFORMATION < END CONFIDENTIAL INFORMATION** In response to these comments, EDR and the Applicant have updated the Plan to include:

BEGIN CONFIDENTIAL INFORMATION <



Phase IB Survey Results

The Phase IB archaeological survey was conducted within all areas categorized as elevated archaeological sensitivity that overlapped with areas that were considered for development. Phase IB archaeological survey fieldwork occurred during multiple mobilizations between October 2021 and December 2023 that were concurrent with Facility design to inform the ongoing design and facilitate the avoidance or minimization of potential impacts to sensitive archaeological resources identified by the survey. The results of the Phase IB survey detailed in the *Phase IB Archaeological Survey* report (EDR, 2023a) and *Phase IB Archaeological Survey Addendum Memorandum* (EDR, 2023b) are summarized here:




Archaeological Sites Recommended for Avoidance

The Phase IB report recommended that BEGIN CONFIDENTIAL INFORMATION <

END CONFIDENTIAL INFORMATION be avoided by significant ground disturbance during Facility construction, or completion of Phase II investigations if avoidance is not possible. In an effort to avoid impacts to all unevaluated archaeological sites identified in the Phase IB survey,

the Applicant has moved, modified, or eliminated several Facility components. Construction techniques were modified to avoid ground disturbance within 50 feet of **BEGIN CONFIDENTIAL INFORMATION SEND CONFIDENTIAL INFORMATION**



>END CONFIDENTIAL INFORMATION

Since the submission of the Phase IB report, the Facility's proposed APE was modified to include an access road within the 50-foot avoidance buffer of site **BEGIN CONFIDENTIAL INFORMATION SEND CONFIDENTIAL INFORMATION** Originally, the Applicant had proposed limited grading within the 50-foot avoidance buffer. In response to OPRHP comments that did not support that proposal, the Applicant has redesigned the access road to install timber matting where the Facility's limits of disturbance overlap the site's 50-foot avoidance buffer and has removed all grading and ground disturbance. Additional information for site **BEGIN CONFIDENTIAL INFORMATION SEND CONFIDENTIAL INFORMATION** is included below.

Table 1. Summary of Site Impacts BEGIN CONFIDENTIAL INFORMATION <

Site	Site Description	Current Status, Recommendation	Figure

¹ Note that in some instances the 50-foot avoidance buffer has been clipped to exclude established roadways and/or driveways where significant soil disturbance during construction and ongoing disturbance during maintenance has removed or compromised the stratigraphic integrity of natural soils.

Hoffman Falls Wind Project – Revised Archaeological Site Avoidance Plan March 18, 2024

Site	Site Description	Current Status, Recommendation	Figure

> END CONFIDENTIAL INFORMATION

Discussion of Site BEGIN CONFIDENTIAL INFORMATION <

Description: Site BEGIN CONFIDENTIAL **INFORMATION** >END **CONFIDENTIAL INFORMATION** is associated with a map documented structure and was identified during systematic shovel testing on the edge of a harvested cornfield. The site consisted of a mid-nineteenth to early twentieth century historic foundation spread over approximately 321 square meters. Standing architectural remains were identified and consist of stacked stones with mortar and is separated into two rooms. Artifacts consisted of architectural materials such as brick and mortar and modern trash. The site was observed outside of the testing area and no artifacts were collected during testing (Figure 1). EDR archaeologists tested along the standing foundation, but no artifacts were recovered from shovel testing. Artifacts were only observed from the walkover during documentation and recording of the historic foundation. Artifacts observed include bicycles, decaying wood, machine cut nails, modern farming equipment, and modern trash. No artifacts were collected from within this site.

Impacts: No impacts are proposed within the delineated boundary of site **BEGIN CONFIDENTIAL** INFORMATION **CONFIDENTIAL INFORMATION** An access road is

proposed to partially overlap the southwestern portion of the site's 50-foot avoidance buffer. The Applicant has redesigned the access road within the 50-foot avoidance buffer to eliminate all proposed grading and committed to the use of timber matting to avoid all ground disturbance. As such, EDR considers site **BEGIN CONFIDENTIAL INFORMATION SEND CONFIDENTIAL INFORMATION** fully avoided.

<u>Recommendation</u>: Use of timber matting where portions of the LOD overlap with the 50-foot avoidance buffer of site **BEGIN CONFIDENTIAL INFORMATION SEND CONFIDENTIAL INFORMATION** Erect construction fencing along the edge of the APE facing site **BEGIN CONFIDENTIAL INFORMATION SEND CONFIDENTIAL INFORMATION** clearly marking the area as environmentally sensitive and "no access".

EDR is requesting concurrence from OPRHP that by redesigning the access road to remove proposed grading and by utilizing timber matting, significant ground disturbance within the 50-foot avoidance buffer of site **BEGIN CONFIDENTIAL INFORMATION CONFIDENTIAL INFORMATION** has been fully avoided.

BEGIN CONFIDENTIAL INFORMATION <

>END CONFIDENTIAL INFORMATION

Unanticipated Cultural Resources Discoveries Protocol

The Applicant recognizes that it is possible that unanticipated buried or aboveground archaeological features and/or artifacts may be encountered during Facility construction. Therefore, to provide additional safeguards against the possibility that the proposed Facility might impact unidentified archaeological resources, EDR, on behalf of the Applicant, will prepare an Unanticipated Cultural Resources Discovery Protocol (UDP). The UDP will outline the steps for dealing with unanticipated discoveries of cultural resources which may be encountered during construction of the proposed Facility. This protocol will include stopping work, notifying the appropriate personnel (e.g., ORES, NYSHPO, Indigenous Nations), and photographing the finds. A site visit by an archaeologist to further investigate and document the discovery may be necessary, and appropriate mitigation measures will be determined. This process will occur in consultation with NYSHPO and Native American Nation representatives as appropriate. UDPs are written to provide construction contractors guidance and protocols for identifying possible archaeological material and/or human remains uncovered during construction, and similar protocols will be followed by archaeological crews during Phase II work.

In the event of an unanticipated discovery of potential human remains and/or funerary objects during the Phase II investigation, all work in the immediate vicinity will stop until further notice and the NYSHPO, the county coroner/medical examiner, local law enforcement, and all consulting parties identified in the Protocol will be contacted. The potential remains/funerary objects will be treated with respect, left *in situ* by on-site personnel, and protected from further disturbance. If human remains or funerary objects are determined to be Indigenous, a treatment plan will be developed in consultation with the NYSHPO and the appropriate Nations, consistent with established protocols and guidance. These will include NYSHPO's Human Remains Discovery Protocol (2021), the Advisory Council on Historic Preservation's *Policy Statement on Burial Sites, Human Remains and Funerary Objects* (ACHP, 2023), and the *Haudenosaunee Policy on Human Remains* (Grand Council of the Haudenosaunee, 2014).

The NYSHPO, ACHP, and Haudenosaunee human remains protocols all require temporary suspension of activity in the vicinity of the discovery, protection of discovered remains, notification of NYSHPO and Indigenous representatives, and consultation regarding treatment of remains. The coroner and local law enforcement will make the official ruling on the nature of the remains, being either forensic or archaeological. A decision concerning avoidance or hand excavation of the burial and final disposition of the remains shall be made by consulting parties.

Conclusion

To avoid impacts to unevaluated archaeological sites identified in the Phase IB survey, the Applicant has moved or modified a number of Facility components. BEGIN CONFIDENTIAL >END CONFIDENTIAL INFORMATION < **INFORMATION** have been completely avoided by the Facility's APE. One site, **BEGIN** CONFIDENTIAL INFORMATION < >END CONFIDENTIAL INFORMATION is located within 50 feet of the Facility's APE. Since the submission of the Phase IB survey report, the Facility's proposed APE was modified to include an access road in row cropland within 50 feet of site BEGIN CONFIDENTIAL INFORMATION < >END CONFIDENTIAL **INFORMATION** In a previous version of this Plan, the Applicant had proposed limited grading within the 50-foot avoidance buffer. As a response to OPRHP comments, the Applicant has redesigned the access road and removed all grading from within the site's 50-foot avoidance buffer. In addition, the Applicant has committed to the use of timber matting within that area to fully avoid ground disturbance. As such, EDR recommends that site **BEGIN CONFIDENTIAL** INFORMATION < >END CONFIDENTIAL INFORMATION as well as the other nine unevaluated sites, have been fully avoided by the proposed Facility and is requesting concurrence from OPRHP on this recommendation.

To provide additional safeguards against the possibility that the proposed Facility might impact unidentified archaeological resources, EDR, on behalf of the Applicant, will prepare an UDP which will outline the steps for dealing with unanticipated discoveries of cultural resources which may be encountered during construction of the proposed Facility.

If you have any questions/concerns or would like to discuss the information described herein, please contact me at <u>jkwiatek@edrdpc.com</u> or (908) 295-5284 and/or Doug Pippin at <u>dpippin@edrdpc.com</u> or (585) 752-6147.

Thank you very much for your time.

Sincerely,

Joseph Zwiatch

Joseph Kwiatek EDR Archaeology Project Manager

Attachments:

Attachment A

Archaeological Sites Avoided by Archaeological Sites Avoided by Facility Construction

References

Advisory Council on Historic Preservation (ACHP). 2023. *Policy Statement on Burial Sites, Human Remains, and Funerary Objects*. Available at <u>https://www.achp.gov/sites/default/files/policies/2023-07/PolicyStatementonBurialSitesHumanRemainsandFuneraryObjects30June2023.pdf</u> (Accessed October 2023).

Environmental Design & Research, Landscape Architecture, Engineering, and Environmental Service, D.P.C. (EDR). 2023a. *Phase IB Archaeological Survey, Hoffman Falls Wind Project, Towns of Eaton, Fenner, Nelson, and Smithfield, Madison County, New York*. Report prepared for Hoffman Falls Wind LLC (a wholly owned subsidiary of Liberty Renewables, Inc.), by EDR, Syracuse, NY. December 2023.

Environmental Design & Research, Landscape Architecture, Engineering, and Environmental Service, D.P.C. (EDR). 2023b. *Hoffman Falls Wind Project, Towns of Eaton, Fenner, Nelson, and Smithfield, Madison County, New York, Phase IB Archaeological Survey Addendum Memorandum*. Prepared for Hoffman Falls Wind LLC (a wholly owned subsidiary of Liberty Renewables, Inc.), by EDR, Syracuse, NY. December 2023.

Grand Council of the Haudenosaunee. 2014. *Haudenosaunee Policy on Human Remains*. Grand Council of Haudenosaunee. Available at <u>https://www.indiantime.net/story/2014/06/26/culture/cultural-</u> <u>corner/14470.html</u> (Accessed October 2023).

New York Archaeological Council (NYAC). 1994. *Standards for Cultural Resources Investigations and the Curation of Archaeological Collections in New York* State. New York State Office of Parks, Recreation, and Historic Preservation, Waterford, NY.

New York State Office of Parks, Recreation, and Historic Preservation (NYSHPO). 2005. *New York State Historic Preservation Office (SHPO) Phase I Archaeological Report Format Requirements*. On file, New York State Office of Parks, Recreation, and Historic Preservation, Waterford, NY. Available at <u>https://cris.parks.ny.gov/</u>.

New York State Office of Parks, Recreation, and Historic Preservation (NYSHPO). 2021. *New York State Historic Preservation Office Human Remains Discovery Protocol*. New York State Office of Parks, Recreation, and Historic Preservation, Waterford, NY.

Attachment A

Archaeological Sites Avoided by Facility Construction